Shelley & Jon,

USIC was able to provide me with their Locate Ticket Reports for tickets associated with Complaint Case Numbers 19-049, 19-050 and 19-060. I am attaching them to this email.

Below is David Gallant's summary of USIC's work associated with these three tickets.

19-063 (Snohomish PUD Case 19-050)

Ticket # 18362799 Ticket due 8/24 Marked 8/22 We actually marked on-time but looking at notes it appears we missed a section of these marking instructions. We promptly went out there upon this contractor calling and marked where we needed.

19-064 (Snohomish PUD Case 19-049)

Ticket #18536674

Due 12/25

We originally cleared this on 12/21. Area not marked in white as ticket stated and tech was confused on instructions.

Sent out a tech the same time contractor called us on 12/27 and marked this out with them onsite. Area still not marked in white.

There are notes in this claim that we (USIC) asked the contractor "not to be too hard on locator". This is because this contractor has a history of being verbally abusive to locators and has told our techs how he "can get people fired".

19-065 (Snohomish PUD Case 19-060)

Ticket 19235521

Due 6/8

We originally cleared this on 6/5. Our tech was not sure of the area marked in white as there were faded marks. This pole with utilities running down it are at the farthest point of this work area, and the utilities are not on the print. These utilities also run away from the direction this contractor needed to go. We responded right away.

It appears that these three tickets are the same three tickets that you will be reviewing with Frontier tomorrow.

Please let me know if you have any questions.

Erin Burke Snohomish County PUD (425) 783-4745



Washington Ticket#: 19235521 2 FULL BUSINESS DAYS Send To: GTE01 Seq No: 21 Map Ref: Date: 6/05/19 Time: 6:36 AM Transmit. Original Call Date: 6/05/19 Time: 6:32 AM Type: CALL Work to Begin Date: 6/08/19 Time: 12:00 AM Caller Information _____ _____ _____ Company : AUSTINS LEND-A-HAND CORP Type : CONTRACTOR Contact Name: AUSTIN BOUGIE Phone: (360)387-1442 Alt. Contact: AUSTIN - CELL - CALL Phone: (425)923-6510 Best Time : ANYTIME Address : PO BOX 186; STANWOOD, WA 98292 Fax : Caller Email: abougie@frontier.com Dig Site Information _____ Type of Work: INSTALL NEW UTILITIES AND A NEW SHOP PAD Work Being Done For: RON MANZ Dig Site Location _____ County : ISLAND State: WA Place : CAMANO Address: 495 Street: TILLICUM WAY Nearest Intersecting Street: ARROWHEAD ROAD Location of Work: EXCAVATION SITE IS ON THE S SIDE OF THE ROAD. : THE ADD IS APX 1/2 MILE EAST OF THE INTERSECTION. : MARK FROM THE PAVEMENT GOING SOUTH FOR THE WIDTH OF THE LOT 650 FT SOUTH, : THE CLEARED AREA IN THE WOODS. : +++++THERE IS A GATE ON TILLICUM, THE GATE CODE IS POUND 1964++++ Remarks: AREA MARKED IN WHITE. : BEST INFO AVAILABLE Twp: 32N Rng: 3E Sect-Qtr: 8-SW,18,17,7 Map Excavation Coordinates for # Polygons: 1 Poly 1: NW Lat: 48.269648 Lon: -122.468060 SE Lat: 48.260973 Lon: -122.448830 Additional Members Notified: _____ District Company MarkingConcern CustService Repair ABCWA01 ARROWHEAD BEACH WATER ASS (360)466-4443 (360)466-4443 (360)466-4443 CASCADE NATURAL GAS-MT VE (360)336-6156 (888)522-1130 (888)522-1130 CNG17 NLNDTV05 WAVE BROADBAND (800)778-9140 (866)928-3123 (866)928-3123 SNOPUD05 SNOHOMISH PUD #1 ELEC (800)778-9140 (425)783-1000 (425)783-1000 Link To Map for GTE01: https://wa.itic.occinc.com/42H9-Z25-FWK-28A You can use the following link to send an all clear to the caller for this ticket: http://wa.itic.occinc.com/waAllClear42H9-Z25-FWK-28A _____ Email From: wa@occinc.com Email_Subject: 2 FULL BUSINESS DAYS 19235521 Email_Recv_Date: 2019-06-05 08:36:47 CDT Email_Sent_Date: 2019-06-05 08:36:46 CDT Email_MessageID: <20190605133646.E55E5378186A@or.occinc.com> Email_host: tickets8.811tickets.com Email_user: 811.wa.oc Email_To: 811.wa.oc@tickets.811tickets.com

Email_ContentType: text/plain; charset="us-ascii"

Email_Timestamp: 2019-06-05 08:37:53 CDT





Ticket Position:

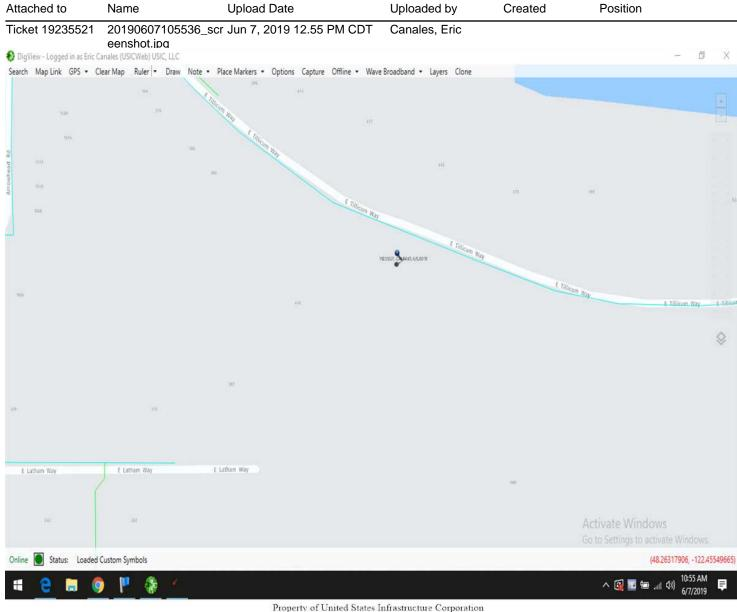
0,0 12.101 W		. nomao, onoun		5	0	0	C.a.t. 0/0/10 12:101 W 0D1	
6/5 08:39 AM CDT 6/5 12:13 PM	Г Assigned Visit / Work	System Thomas, Shedrig	FRONTIER TEL WA GTE01 ck -	0	0		Assigned from WA ID MT - TI Start: 6/5/19 12:13 PM CDT	
6/5 08:39 AM CDT	Γ Status	WA ID MT - TDL	TEL WA GTE01	1	1		Not Yet Marked - Send to DL	
6/5 08:39 AM CDT	Γ Visit / Work	WA ID MT - TDL		0	0	0	Start: 6/5/19 8:39 AM CDT E	End: 6/5/19 8:39 AM
6/5 08:38 AM CDT	F Parsed	-	-	0	0	0	Time Type = Afterhours	
6/5 08:38 AM CDT	Parsed	-	-	0	0	0	Transmission #: null Feed: W	/AOC
6/5 08:38 AM CDT	F Parsed	-	-	0	0	0	Time Type = Afterhours	
6/5 08:38 AM CDT	F Parsed	-	-	0	0	0	Transmission #: null Feed: W	AOC
6/5 08:37 AM CDT	Γ Assigned	System	Wave Brnd WA NLNDTV05	0	0	0	Assigned from (-) to [DL Hold	off 5]
6/5 08:37 AM CDT	Γ Assigned	System	Snopud Ele WA SNOPUD05	0	0	0	Assigned from (-) to [DL Hold	off 5]
6/5 08:37 AM CDT	Γ Assigned	System	FRONTIER TEL WA GTE01	0	0	0	Assigned from (-) to WA ID M	T - TDL
6/5 08:37 AM CDT	Γ Assigned	System	Wave Brnd WA NLNDTV05	0	0	0	Assigned from Click, Tamra to	o [DL Holdoff 5]
6/5 08:37 AM CDT	F Assigned	System	Snopud Ele WA SNOPUD05	0	0	0	Assigned from Click, Tamra to	o [DL Holdoff 5]
			TEL WA,Wave Brnd WA,Snopud					
6/5 08:37 AM CDT	Γ Parsed	-	WA,Wave Brnd WA,Snopud FRONTIER	0	0	0	Time Type = Afterhours	
6/5 08:37 AM CD1	F Parsed	-	FRONTIER TEL	0	0	0	Transmission #: null Feed: W	/AOC
6/5 08:37 AM CDT	Γ Info	System	-	0	0	0	Area = WA - DL	
6/5 08:37 AM CDT	Γ Info	System	-	0	0	0	Meet = false	
6/5 08:37 AM CDT		System	-	0	0		Emergency = false	
Ticket Activity Hist Date/Time	ory: Type	User	Utility	Feet	Minute	Addr.	Description	
FRONTIER TEL	GTE01	Not Marked	Excavation Site Clear*			WAI	D MT - DL CLOS	SED
Wave Brnd WA I Snopud Ele WA	NLNDTV05 SNOPUD05	Not Marked Not Marked	Excavation Site Clear Excavation Site Clear				ales, Eric CLOS ales, Eric CLOS	
<u> </u>	Term ID	Status	Detail					e Open?
Locates on this tic		Status	Detail			Assig	ned To Locate	e Open?



CDT							13 PM CDT
6/5 12:13 PM CDT	Status	Thomas, Shedrick	FRONTIER TEL WA GTE01	1	1	0	Not Marked - Excavation Site Clear* (Closed)
6/5 12:13 PM CDT	Assigned	Thomas, Shedrick	Snopud Ele WA SNOPUD05	0	0	0	Assigned from [DL Holdoff 5] to Click, Tamra
6/5 12:13 PM CDT	Assigned	Thomas, Shedrick	Wave Brnd WA NLNDTV05	0	0	0	Assigned from [DL Holdoff 5] to Click, Tamra
6/5 12:13 PM CDT	Email notification	System		0	0	0	queued abougie@frontier.com: WA - Ticket Status Notification
6/5 12:21 PM CDT	Assigned	Maneval, Joseph	Wave Brnd WA NLNDTV05	0	0	0	Assigned from Click, Tamra to Canales, Eric
6/5 12:21 PM CDT	Assigned	Maneval, Joseph	Snopud Ele WA SNOPUD05	0	0	0	Assigned from Click, Tamra to Canales, Eric
6/7 12:53 PM CDT	Visit / Work	Canales, Eric	-	0	0	0	Start: 6/7/19 12:53 PM CDT End: 6/7/19 1:01 PM CDT
6/7 01:01 PM CDT	Status	Canales, Eric	Snopud Ele WA SNOPUD05	1	4	0	Not Marked - Excavation Site Clear (Closed)
6/7 01:01 PM CDT	Status	Canales, Eric	Wave Brnd WA NLNDTV05	1	4	0	Not Marked - Excavation Site Clear (Closed)
6/7 01:01 PM CDT	Attachments	Canales, Eric	-	0	0	0	Upload Intend: Files jpg,12; Location:48.2651004,-122.4559269
6/13 11:54 AM CDT	Attachments	Canales, Eric	-	0	0	0	Upload Intend: Files jpg,5; Location:48.2650064,-122.4535785



Attachments



Property of United States Infrastructure Corporation Screenshot taken on 6/7/2019 10:55:36 AM

















Property of United States Infrastructure Corporation Photo created on 06/13/2019 09:45:31 AM PDT









































Property of United States Infrastructure Corporation Photo created on 06/07/2019 11:00:49 AM PDT









Property of United States Infrastructure Corporation Photo created on 06/07/2019 11:00:56 AM PDT







Attached to	Name	Upload Date	Uploaded by	Created	Position
Ticket 19235521	notification.eml	Jun 5, 2019 12.13 PM CDT	System		
Ticket 19235521	WAOC-2019-06-05- 08-37-37-472.txt	Jun 5, 2019 8.37 AM CDT	System		
Ticket 19235521	WAOC-2019-06-05- 08-37-37-509.txt	Jun 5, 2019 8.38 AM CDT	System		
Ticket 19235521	WAOC-2019-06-05- 08-37-53-103.txt	Jun 5, 2019 8.38 AM CDT	System		



Washington Ticket#: 18536674 2 FULL BUSINESS DAYS Send To: SNOPUD05 Seq No: 107 Map Ref: Date: 12/20/18 Time: 9:39 PM Transmit Original Call Date: 12/20/18 Time: 9:29 PM Type: CALL Work to Begin Date: 12/25/18 Time: 12:00 AM Caller Information _____ Company : AUSTINS LEND-A-HAND CORP Type : CONTRACTOR Contact Name: KRISTINE BOUGIE Phone: (360)387-1442 Alt. Contact: AUSTIN - CELL - CALL Phone: (425)923-6510 Best Time : ANYTIME Address : PO BOX 186; STANWOOD, WA 98292 Fax : Caller Email: abougie@frontier.com Dig Site Information _____ Type of Work: REMOVE STUMPS AND GRADE NEWLY LOGGED AREA Work Being Done For: JOEANN OLSON Dig Site Location _____ County : ISLAND State: WA Place : CAMANO Address: 832 Street: NEW MORNING RD Nearest Intersecting Street: SOLAR WAY Location of Work: EXCAVATION SITE IS ON THE W SIDE OF THE ROAD. : APPROX. 1/2 MILE TO THE N OF SOLAR WAY. MARK 150FT OUT FROM THE WEST SIDE : AND 150FT OUT FROM THE SW SIDES OF THE HOUSE FOR THE WIDTH OF THE HOUSE. : WITHIN THE ENTIRE NEWLY LOGGED AREA Remarks: AREA MARKED IN WHITE. Twp: 31N Rng: 2E Sect-Qtr: 13,12-SW Map Excavation Coordinates for # Polygons: 1 Poly 1: NW Lat: 48.182338 Lon: -122.498542 SE Lat: 48.174548 Lon: -122.496281 Additional Members Notified: _____ District Company MarkingConcern CustService Repair CISA01 CAMANO ISLAND SUMMIT ASSN (360)678-5336 (360)678-5336 (360)678-5336 CSC01 WATER & WW SERVICES DBF C (360)466-4443 (360)466-4443 (360)466-4443 GTE01 FRONTIER COMMUNICATIONS N (800)778-9140 (877)462-8188 (877)462-8188 (800)778-9140 (866)928-3123 (866)928-3123 NLNDTV05 WAVE BROADBAND ------Email_From: wa@occinc.com Email_Subject: 2 FULL BUSINESS DAYS 18536674 Email_Recv_Date: 2018-12-20 23:39:31 CST Email_Sent_Date: 2018-12-20 23:39:30 CST Email_MessageID: <20181221053930.1F12D2E80EA1@or.occinc.com> Email_host: tickets8.811tickets.com Email_user: 811.wa.oc Email_To: 811.wa.oc@tickets.811tickets.com Email_ContentType: text/plain; charset="us-ascii"





Ticket Position:

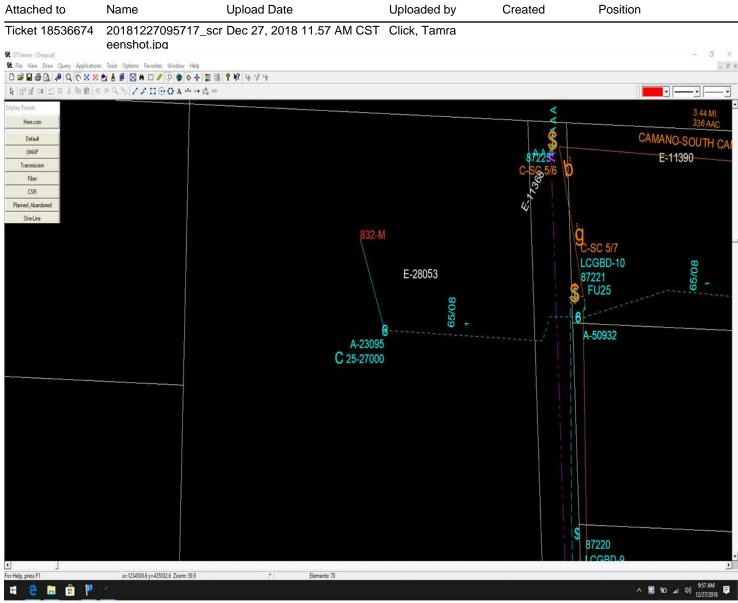
Locates on this ticket:									
	Utility	Term ID	Status	Detail			Assig	ned To	Locate Open?
	FRONTIER TEL	GTE01	Not Marked	Excavation Site Clear			Eyle	r, Brent	CLOSED
	Wave Brnd WA	NLNDTV05	Not Marked	Excavation Site Clear			-	r, Brent	CLOSED
	Snopud Ele WA		Not Marked	Excavation Site Clear			-	r, Brent	CLOSED
			Not Marked				Lyic		OLOOLD
	Ticket Activity His	story:							
	Date/Time	Туре	User	Utility	Feet	Minute	Addr.	Description	
		Info		<u></u>	0	0		·	
	12/20 11:39 PM CST	IIIIO	System	-				Emergency = false	
	12/20 11:39 PM CST	Info	System	-	0	0	0	Meet = false	
	12/20 11:39 PM CST	Info	System	-	0	0	0	Area = WA - DL	
	12/20 11:39 PM CST	Parsed	-	FRONTIER TEL WA,Wave Brnd WA,Snopud	0	0	0	Transmission #: null F	Feed: WAOC
	12/20 11:39 PM CST	Parsed	-	FRONTIER TEL WA,Wave Brnd WA,Snopud	0	0	0	Time Type = Afterhour	'S
	12/20 11:39 PM CST	Assigned	System	Snopud Ele WA SNOPUD05	0	0	0	Assigned from Click, T	amra to [DL Holdoff 5]
	12/20 11:39 PM CST	Assigned	System	Wave Brnd WA NLNDTV05	0	0	0	Assigned from Click, T	amra to [DL Holdoff 5]
	12/20 11:39 PM CST	Assigned	System	FRONTIER TEL WA GTE01	0	0	0	Assigned from (-) to W	/A ID MT - TDL
	12/20 11:39 PM CST	Assigned	System	Snopud Ele WA SNOPUD05	0	0	0	Assigned from (-) to [D	DL Holdoff 5]
	12/20 11:39 PM CST	Assigned	System	Wave Brnd WA NLNDTV05	0	0	0	Assigned from (-) to [D	DL Holdoff 5]
	12/20 11:40 PM CST	Parsed	-	-	0	0	0	Transmission #: null F	Feed: WAOC
	12/20 11:40 PM CST	Parsed	-	-	0	0	0	Time Type = Afterhour	rs
	12/20 11:41 PM CST	Parsed	-	-	0	0	0	Transmission #: null F	Feed: WAOC
	12/20 11:41 PM CST	Parsed	-	-	0	0	0	Time Type = Afterhour	rs
	12/20 11:42 PM CST	Visit / Work	WA ID MT - TD	L -	0	0	0	Start: 12/20/18 11:42 F PM CST	PM CST End: 12/20/18 11:42
	12/20 11:42 PM CST	Status	WA ID MT - TD	L FRONTIER TEL WA GTE01	1	1	0	Not Yet Marked - Send	d to DL
	12/20 11:42 PM CST	Assigned	System	FRONTIER TEL WA GTE01	0	0	0	Assigned from WA ID	MT - TDL to WA ID MT - DL
	12/21 08:38 AM	Visit / Work	Jewett, Emily	-	0	0	0	Start: 12/21/18 8:38 A	M CST End: 12/21/18
	19.3201 / 40100			Tial	et Deta	ail			
					er riele				



CST						8:39 AM CST
12/21 08:39 AM CST	Status	Jewett, Emily	FRONTIER TEL WA GTE01	1	1	0 Not Yet Marked - Send to Field*
12/21 08:39 AM CST	Assigned	Jewett, Emily	FRONTIER TEL WA GTE01	0	0	0 Assigned from WA ID MT - DL to Click, Tamra
12/21 08:39 AM CST	Assigned	Jewett, Emily	Snopud Ele WA SNOPUD05	0	0	0 Assigned from [DL Holdoff 5] to Click, Tamra
12/21 08:39 AM CST	Assigned	Jewett, Emily	Wave Brnd WA NLNDTV05	0	0	0 Assigned from [DL Holdoff 5] to Click, Tamra
12/21 08:54 AM CST	Assigned	Maneval, Joseph	Snopud Ele WA SNOPUD05	0	0	0 Assigned from Click, Tamra to Eyler, Brent
12/21 08:54 AM CST	Assigned	Maneval, Joseph	FRONTIER TEL WA GTE01	0	0	0 Assigned from Click, Tamra to Eyler, Brent
12/21 08:54 AM CST	Assigned	Maneval, Joseph	Wave Brnd WA NLNDTV05	0	0	0 Assigned from Click, Tamra to Eyler, Brent
12/21 12:39 PM CST	Visit / Work	Eyler, Brent	-	0	0	0 Start: 12/21/18 12:39 PM CST End: 12/21/18 12:46 PM CST
12/21 12:46 PM CST	Note	Eyler, Brent	-	0	0	0 site is not clear, but there is not white paint or clear work area.
12/21 12:46 PM CST	Status	Eyler, Brent	FRONTIER TEL WA GTE01	1	3	0 Not Marked - Excavation Site Clear (Closed)
12/21 12:46 PM CST	Status	Eyler, Brent	Snopud Ele WA SNOPUD05	1	2	0 Not Marked - Excavation Site Clear (Closed)
12/21 12:46 PM CST	Status	Eyler, Brent	Wave Brnd WA NLNDTV05	1	2	0 Not Marked - Excavation Site Clear (Closed)
12/27 12:10 PM CST	Note	Click, Tamra	-	0	0	0 marked from house and shop to transfoer through wrok area



Attachments



Property of United States Infrastructure Corporation Screenshot taken on 12/27/2018 9:57:18 AM


































Property of United States Infrastructure Corporation Photo created on 12/27/2018 10:07:13 AM PST






Property of United States Infrastructure Corporation Photo created on 12/27/2018 10:07:21 AM PST





Property of United States Infrastructure Corporation Photo created on 12/27/2018 10:07:22 AM PST





Property of United States Infrastructure Corporation Photo created on 12/27/2018 10:07:25 AM PST





Property of United States Infrastructure Corporation Photo created on 12/27/2018 10:07:26 AM PST

















Property of United States Infrastructure Corporation Photo created on 12/27/2018 10:08:08 AM PST





Property of United States Infrastructure Corporation Photo created on 12/27/2018 10:08:11 AM PST






Property of United States Infrastructure Corporation Photo created on 12/27/2018 10:08:15 AM PST





Property of United States Infrastructure Corporation Photo created on 12/27/2018 10:08:17 AM PST





Property of United States Infrastructure Corporation Photo created on 12/27/2018 10:08:18 AM PST





Property of United States Infrastructure Corporation Photo created on 12/27/2018 10:08:20 AM PST





Property of United States Infrastructure Corporation Photo created on 12/27/2018 10:08:21 AM PST





Property of United States Infrastructure Corporation Photo created on 12/27/2018 10:08:22 AM PST





Property of United States Infrastructure Corporation Photo created on 12/27/2018 10:08:23 AM PST





Property of United States Infrastructure Corporation Photo created on 12/27/2018 10:08:28 AM PST









Property of United States Infrastructure Corporation Photo created on 12/27/2018 10:08:30 AM PST





Property of United States Infrastructure Corporation Photo created on 12/27/2018 10:08:31 AM PST



Washington Ticket#: 18362799 2 FULL BUSINESS DAYS Send To: SNOPUD05 Seq No: 203 Map Ref: Date: 8/20/18 Time: 2:55 PM Transmit Original Call Date: 8/20/18 Time: 2:34 PM Type: WEB Work to Begin Date: 8/24/18 Time: 12:00 AM Caller Information _____ _____ _____ Company : AUSTIN'S LEND-A-HAND CORPORATI Type : NON-MEMBER Contact Name: AUSTIN BOUGIE Phone: (425)923-6510 Alt. Contact: KRISTINE BOUGIE Phone: (425)923-6510
 Best Time
 Fax
 :

 Address
 : PO BOX 186 PO BOX 186; STANWOOD, WA 98292
Caller Email: MRSB.MO.ME@GMAIL.COM Dig Site Information _____ Type of Work: DIG NEW POWER TRENCH FROM POLE TO WELLHEAD Work Being Done For: CHUCK BURROWS Dig Site Location _____ County : ISLAND State: WA Place : CAMANO Address: 472 Street: LEHMAN DR Location of Work: DIGGING NEW POWER TRENCH. FROM POWER SOURCE AT STREET : (PEDESTAL/POLE) TO WELLHEAD IN THE MIDDLE OF THE LOT, DUE WEST OF POLE, : APPROXIMATELY 180 FEET. THE WELLHEAD IS IN THE OPEN NEAR THE SMALL SHED. : GATE CODE IS 1234. AREA MARKED IN WHITE. Remarks: AREA MARKED IN WHITE Map Twp: 31N Rng: 3E Sect-Qtr: 7-NW Excavation Coordinates for # Polygons: 1 Poly 1: NW Lat: 48.193715 Lon: -122.478530 SE Lat: 48.193481 Lon: -122.477870 Additional Members Notified: _____ District Company MarkingConcern CustService Repair NLNDTV05 WAVE BROADBAND (800)778-9140 (866)928-3123 (866)92 (800)778-9140 (866)928-3123 (866)928-3123 NLNDTV05 WAVE BROADBAND _____ Email_From: wa@occinc.com Email_Subject: 2 FULL BUSINESS DAYS 18362799 Email_Recv_Date: 2018-08-20 16:55:42 CDT Email Sent Date: 2018-08-20 16:55:41 CDT Email_MessageID: <20180820215541.C05182E81DAB@or.occinc.com> Email_host: tickets6.811tickets.com Email_user: 811.wa.oc Email_To: 811.wa.oc@tickets.811tickets.com Email_ContentType: text/plain; charset="us-ascii"

Email_Timestamp: 2018-08-20 16:56:40 CDT



Ticket Position:

Locates on this ticket:										
	Utility	Term ID	Status	Detail			Assigned To		Locate Open?	
	Wave Brnd WA	NLNDTV05	Marked	Paint Only	Click, Tamra		, Tamra	CLOSED		
	Snopud Ele WA	SNOPUD05	Marked	Paint Only			Click, Tamra		CLOSED	
	Ticket Activity His	•			_					
	Date/Time	Туре	User	Utility				Description		
	8/20 04:56 PM CDT	Info	System	-	0	0	0	Emergency = false		
	8/20 04:56 PM CDT	Info	System	-	0	0	0	Meet = false		
	8/20 04:56 PM CDT	Info	System	-	0	0	0	Area = WA_SEA_BHM_200802.11		
	8/20 04:56 PM CDT	Parsed	-	Wave Brnd WA,Snopud Ele WA	0	0	0	Transmission #: null Feed: WAOC		
	8/20 04:56 PM CDT	Parsed	-	Wave Brnd WA,Snopud Ele WA	0	0	0	Time Type = Normal		
	8/20 04:56 PM CDT	Assigned	System	Snopud Ele WA SNOPUD05	0	0	0	Assigned from (-) to Cli	ick, Tamra	
	8/20 04:56 PM CDT	Assigned	System	Wave Brnd WA NLNDTV05	0	0	0	Assigned from (-) to Cli	ick, Tamra	
	8/20 04:56 PM CDT	Parsed	-	-	0	0	0	Transmission #: null F	eed: WAOC	
	8/20 04:56 PM CDT	Parsed	-	-	0	0	0	Time Type = Normal		
	8/22 06:00 PM CDT	Visit / Work	Click, Tamra	-	0	0	0	Start: 8/22/18 6:00 PM CDT End: 8/22/18 6:02 PM CDT		
	8/22 06:02 PM CDT	Note	Click, Tamra	-	0	0	0	marked from pole throu	ugh wokr area	
	8/22 06:02 PM CDT	Status	Click, Tamra	Snopud Ele WA SNOPUD05	50	1	0	Marked - Paint Only (C	losed)	
	8/22 06:02 PM CDT	Status	Click, Tamra	Wave Brnd WA NLNDTV05	1	1	0	Marked - Paint Only (C	losed)	
	8/24 04:30 PM CDT	Attachments	Click, Tamra	-	0	0	0	Downloaded 20180822	2160112_20180822160112.jpg	
	8/24 04:52 PM CDT	Note	Click, Tamra	-	0	0	0	came out remarked loc section	ate area missed in first	



Attachments











Property of United States Infrastructure Corporation Photo created on 08/24/2018 14:45:39 PM PDT

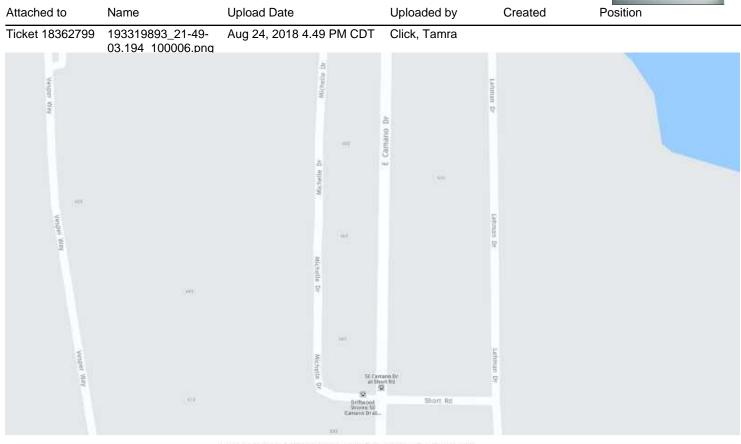




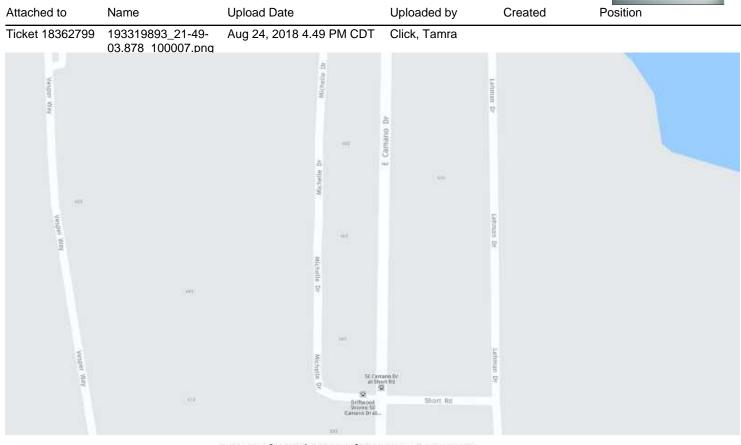




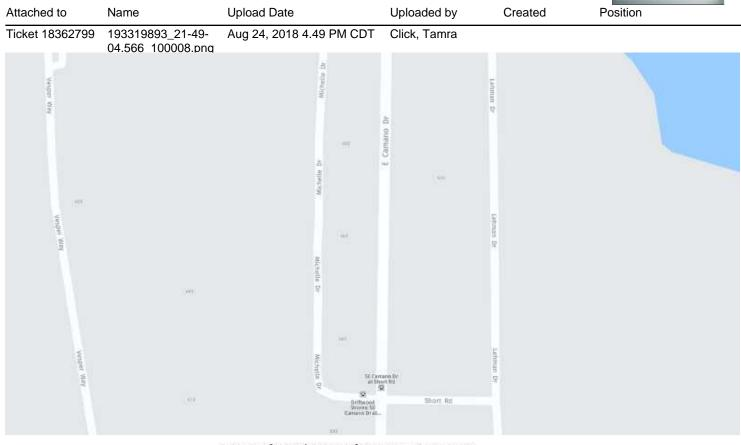




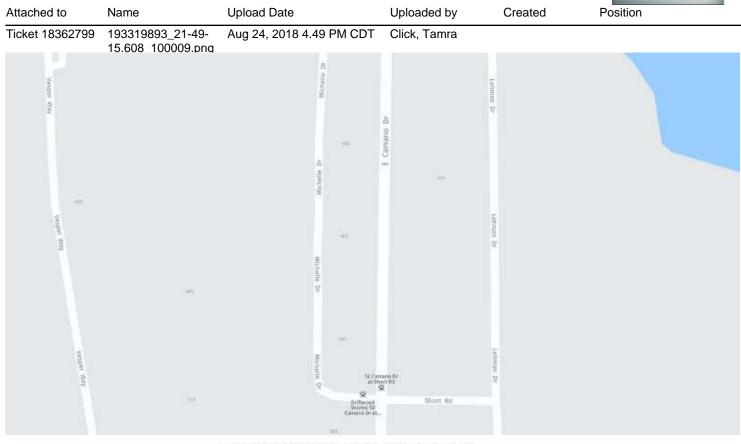




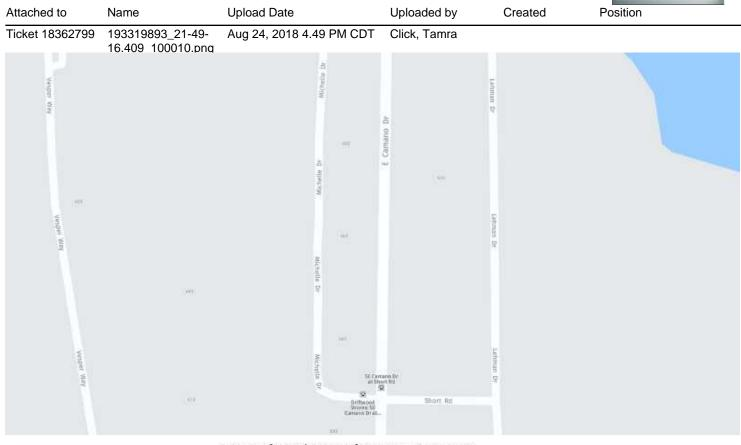




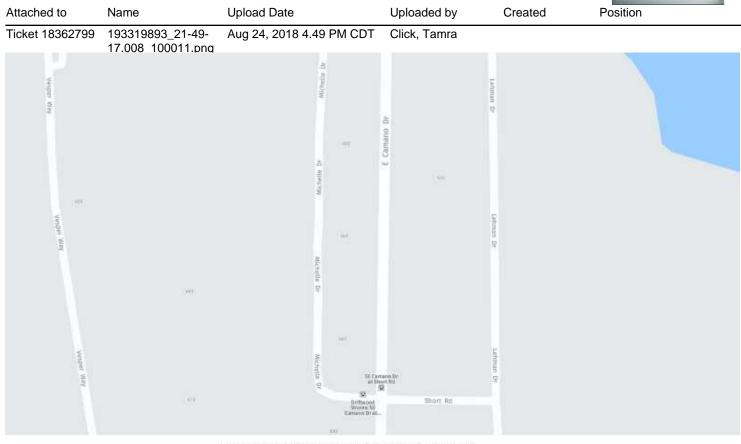




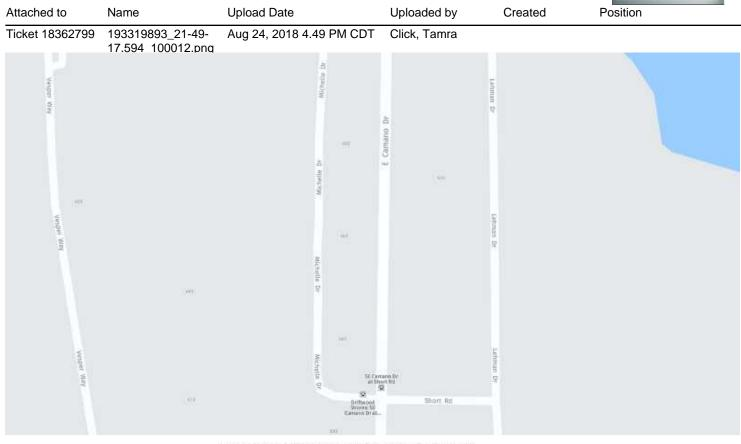




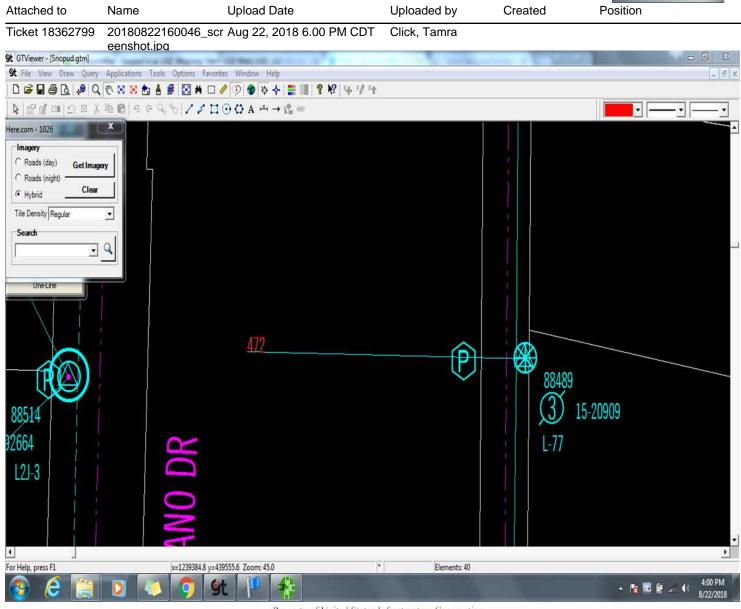












Property of United States Infrastructure Corporation Screenshot taken on 8/22/2018 4:00:46 PM





Property of United States Infrastructure Corporation Photo taken on 8/22/2018 4:01:04 PM





Property of United States Infrastructure Corporation Photo taken on 8/22/2018 4:01:07 PM



Attached to	Name	Upload Date	Uploaded by	Created	Position
Ticket 18362799	20180822160110_20 180822160110.jpg	Aug 22, 2018 6.02 PM CDT	Click, Tamra	8/22/18 4:01	48.2042058,
				Stau Million Incomenter	and the second to be
				n - I aread	- istation of the
			A State of the second	A line to	
		Provide State			
and the second		A STATISTICS		and the second	
No. of Street	1472			i.t.	and the
		- Shartha	Start Red		and the second
and the second		A Carton			
		T. Carlos and			the state of
AND IN AN	and the second		AV AND		
and the second			200 · 10		
Ser.	and a second		N		
				1 4.00	
		1 AL			
		the fail is a second	and the	1000	40
	Total -	672		AND THE R	
				A TENA	ALL AND

Property of United States Infrastructure Corporation Photo taken on 8/22/2018 4:01:10 PM





Property of United States Infrastructure Corporation Photo taken on 8/22/2018 4:01:12 PM



Attached toNameUpload DateUploaded byCreatedPositionTicket 1836279920180822160113_20Aug 22, 2018 6.02 PM CDTClick, Tamra8/22/18 4:0148.2042058,180822160113.jpg



Property of United States Infrastructure Corporation Photo taken on 8/22/2018 4:01:13 PM



Attached to	Name	Upload Date	Uploaded by	Created	Position
Ticket 18362799	20180822160114_20 180822160114.jpg	Aug 22, 2018 6.03 PM CDT	Click, Tamra	8/22/18 4:01	48.2042058,
	A AL				A Stall
			100 m		
	NER	A State of the			
	and the second second				
and the second s			A STATE		
			The state of		
Carl Land	Read Pro				States and the second s
		A Strategy	A NEW STREET	N. Mit	

Property of United States Infrastructure Corporation Photo taken on 8/22/2018 4:01:14 PM



Attached to	Name	Upload Date	Uploaded by	Created	Position
Ticket 18362799	20180822160115_20 180822160115.jpg	Aug 22, 2018 6.03 PM CDT	Click, Tamra	8/22/18 4:01	48.2042058,



Property of United States Infrastructure Corporation Photo taken on 8/22/2018 4:01:15 PM



Attached to	Name	Upload Date	Uploaded by	Created	Position
Ticket 18362799	20180822160116_20 180822160116.jpg	Aug 22, 2018 6.03 PM CDT	Click, Tamra	8/22/18 4:01	48.2042058,



Property of United States Infrastructure Corporation Photo taken on 8/22/2018 4:01:16 PM





Property of United States Infrastructure Corporation Photo taken on 8/22/2018 4:01:17 PM





Property of United States Infrastructure Corporation Photo taken on 8/22/2018 4:01:18 PM



Attached toNameUpload DateUploaded byCreatedPositionTicket 1836279920180822160119_20Aug 22, 2018 6.03 PM CDTClick, Tamra8/22/18 4:0148.2042058,180822160119(0).jpgSectionSectionSectionSectionSection



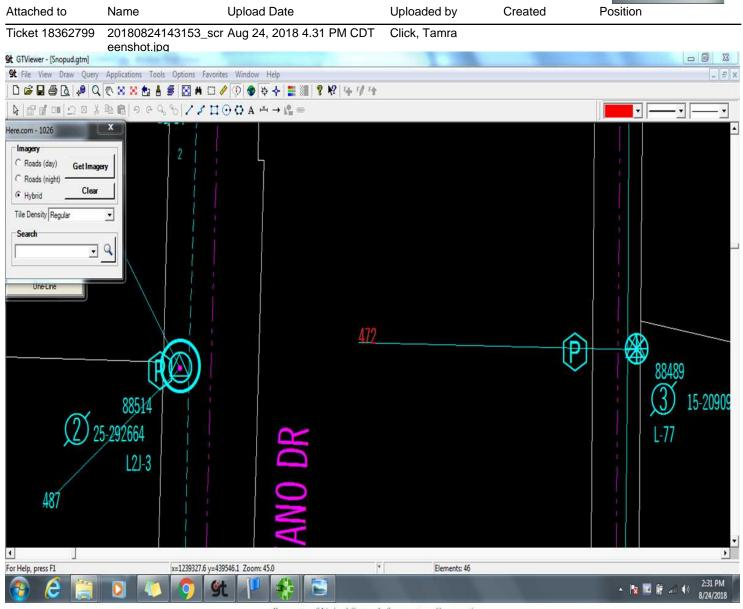
Property of United States Infrastructure Corporation Photo taken on 8/22/2018 4:01:19 PM



Attached to	Name	Upload Date	Uploaded by	Created	Position
Ticket 18362799	20180822160119_20 180822160119.jpg	Aug 22, 2018 6.03 PM CDT	Click, Tamra	8/22/18 4:01	48.2042058,

Property of United States Infrastructure Corporation Photo taken on 8/22/2018 4:01:19 PM





Property of United States Infrastructure Corporation Screenshot taken on 8/24/2018 2:31:54 PM