

Wilder Wi














AGENDA

- ✓ Wildfire Plan Foundation
- ✓ 2021 Wildfire Season Activity
- ✓ Recent Mitigation Activity
- ✓ Public Safety Power Shut-Off
- ✓ Community Outreach



Wildfire Mitigation Plan Foundation

Situationally aware of environmental risks

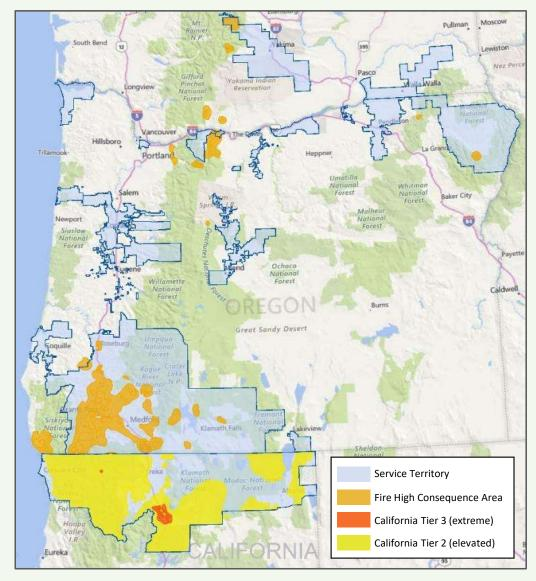
- Monitor fire weather conditions
- Meteorologist department
- Risk modeling / Weather Forecasting
- Increase collaboration and coordination with public safety partners

Resilient system to limit potential for ignition

- Enhanced inspection programs and accelerate certain condition corrections
- Enhance vegetation management practices
- Deploy covered conductor

Rapidly response to fault events

- Deploy more sensitive protective coordination equipment
- Replace fuse locations with non-expulsion equipment
- Implement operational strategies during fire risk periods



2021 FIRE SEASON ACTIVITY

Fire Name	Acreage	Date of Origin	Service Area	County	Distance from Fire	Infrastructure Damage
Hair Road Fire	7,255	June 21, 2021	Walla Walla	Walla Walla	11.8mi	No
Green Ridge Fire	43,694	July 7, 2021	Walla Walla	Columbia Garfield	9.9mi	No
Lick Creek	80,421	July 7, 2021	Walla Walla	Garfield Asotin	12.0mi	No
Burbank Fire	13,000	July 10, 2021	Yakima	Yakima	0mi	No
Schneider Springs Fire	107,322	August 4, 2021	Yakima	Yakima	0mi	Yes

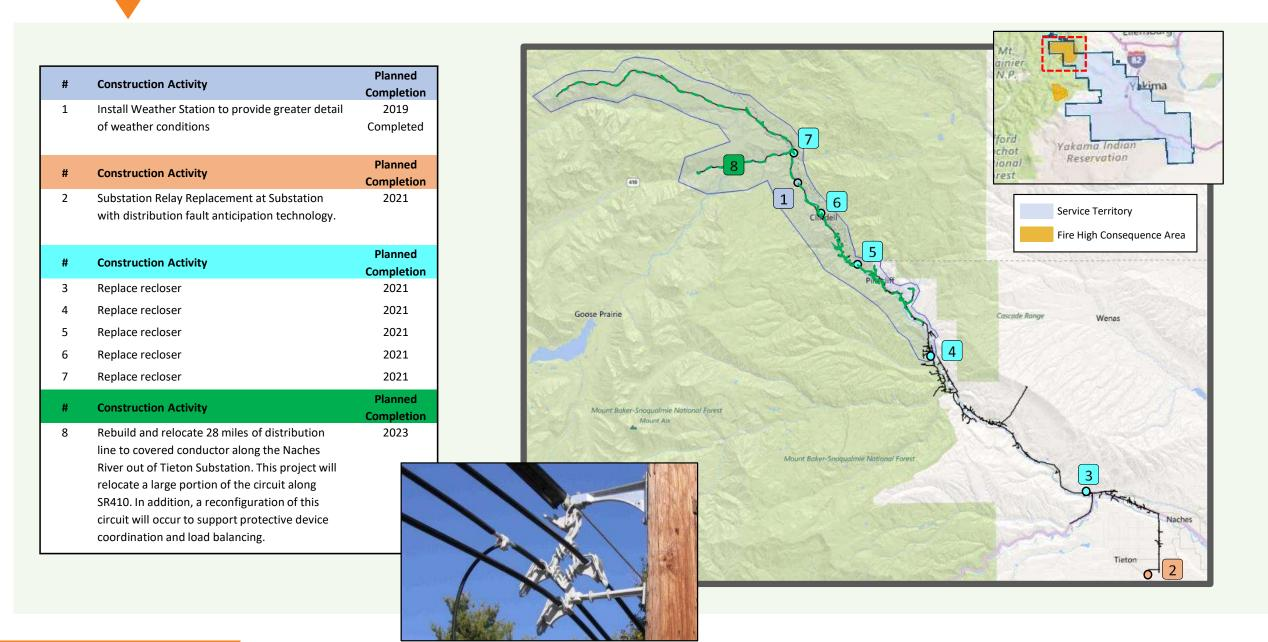
System Interruptions

De-energization occurred at the request of the incident management team for fire fighter safety during backburn operations

Future Opportunities

Communication on back burning –sustained most of damage by the back burns that damaged trees all along the line

RECENT MITIGATION ACTIVITY



PUBLIC SAFETY POWER SHUT-OFF (PSPS)

While primarily elevated through environmental conditions the decision to implement a PSPS also considers additional inputs:

decision to implement a PSPS also considers additional inputs

Environmental

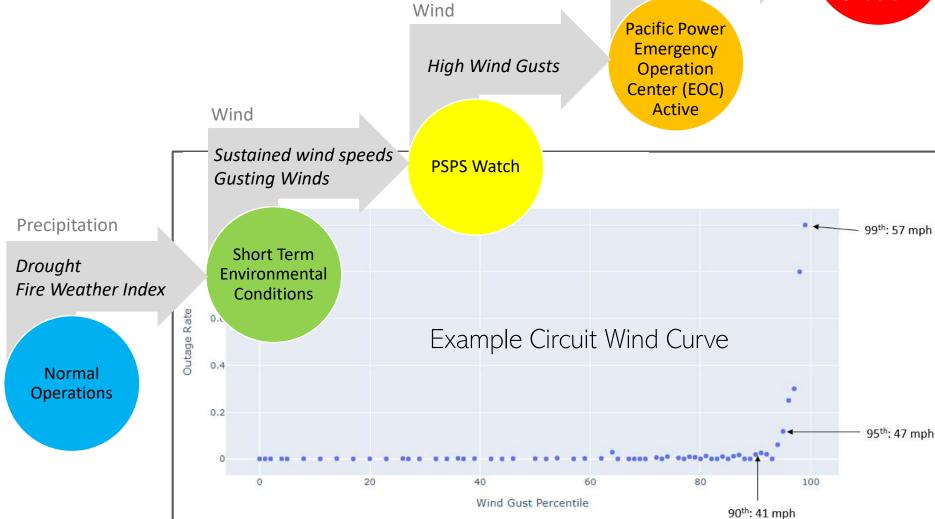
- √ Recent precipitation
- ✓ Wind directionality
- √ Fire activity in service territory

Locational

- ✓ Alternative ways to re-route power to affected areas
- ✓ Impacts on mandatory or voluntary evacuation orders in place

Situational

- ✓ Real-time situational awareness from personnel in the impacted areas
- ✓ Current fire activity in service territory
- ✓ Input from local emergency services and response authorities



Public

Safety

Power

Shut-off

Additional Conditions

Locational


Situational

Environmental

COMMUNITY OUTREACH

- ✓ Advertising
 - Print
 - Radio
 - Digital
 - Social
- ✓ Media outreach
- ✓ Bill message
- ✓ Webinar
- ✓ Informational sheets
- Resource center on website

Customer Communication Wildfire Mitigation and Safety

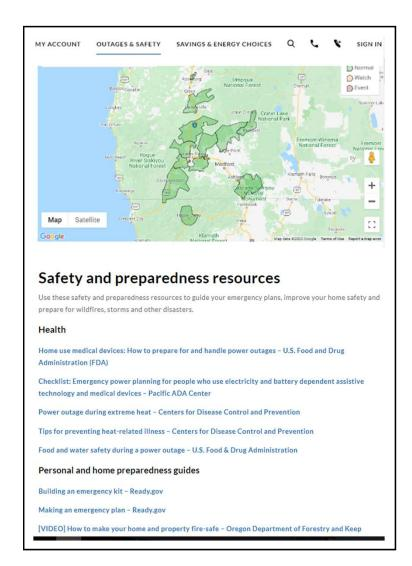






CUSTOMER COMMUNICATION

Public Safety Power Shutoff



Public safety power shutoff forecasting This table shows the Public Safety Power Shutoff status.											
NAME	TODAY	TOMORROW	2 DAYS OUT	3 DAYS OUT	4 DAYS OUT	5 DAYS OUT	6 DAYS OUT				
Azalea / Glendale / Wolf Creek / Sunny Valley	Normal	Normal	Normal	Normal	Normal	Normal	Normal				
Cascade-Siskiyou NM	Normal	Normal	Normal	Normal	Normal	Normal	Normal				
Dunsmuir	Normal	Normal	Normal	Normal	Normal	Normal	Normal				
Happy Camp	Normal	Normal	Normal	Normal	Normal	Normal	Normal				
Hood River / Wasco Rural	Normal	Normal	Normal	Normal	Normal	Normal	Normal				
Hood River Urban (SE)	Normal	Normal	Normal	Normal	Normal	Normal	Normal				
Hood River Urban (West)	Normal	Normal	Normal	Normal	Normal	Normal	Normal				
Illinois Valley	Normal	Normal	Normal	Normal	Normal	Normal	Normal				
Lost Creek Lake	Normal	Normal	Normal	Normal	Normal	Normal	Normal				
Merlin	Normal	Normal	Normal	Normal	Normal	Normal	Normal				

Thank You

