

WASHINGTON UTILITIES AND TRANSPORTATION COMMISSION

	DOCKET NO. TR-			
City of Kent	PETITION TO MODIFY WARNING DEVICES AT A HIGHWAY-			
Petitioner,	RAILROAD GRADE CROSSING			
vs.				
BNSF Railway	USDOT: 085642Y			
Respondent				

The Petitioner asks the Washington Utilities and Transportation Commission to approve modifications to warning devices at a highway-rail grade crossing.

Section 1 – Petitioner's Information

City of Kent
Petitioner
Super Mar 24, 2023
Signature
400 W. Gowe St
Street Address
Kent, WA 98032
City, State and Zip Code
Same as above
Mailing Address, if different than the street address
Rob Brown
Contact Person Name & Signature
253-856-5571 RBrown@KentWA.gov
Contact Phone Number and Email

Section 2 – Respondent's Information

BNSF Railway
Respondent
605 Puyallup Ave
Street Address
Tacoma, WA 98421
City, State and Zip Code
Same as above
Mailing Address, if different than the street address
Alex Funderburg, Jr
Contact Person Name
206-625-6152 alex.funderburgjr@bnsf.com
Contact Phone Number and Email

Section 3 – Crossing Location

1. Existing highway/roadway: S 259th St			
2. Existing railroad: BNSF Railway			
3. USDOT Crossing No.: 085642Y			
4. GPS location: 47.3700634, -122.232908			
5. Railroad mile post (nearest tenth): 17.1			
6. City: Kent County: King			

Section 4 – Highway Information

1.37				
1. Name of highway: S 259th St				
2. Road authority: City of Kent				
3. Average annual daily traffic (AADT): 2,794				
4. Number of lanes: 2				
5. Roadway speed: 25 mph				
6. Is the crossing part of an established truck route? Yes No				
7. If so, trucks are what percent of total daily traffic? 6%				
8. Is the crossing part of an established school bus route? Yes No				
9. If so, how many school buses travel over the crossing each day?				
10. Describe any changes to the information in 1 through 7, above, expected within ten years:				
No changes beyond background growth are expected within the next 10 years				
11. What is the available sight distance from the stop bar (or 25 feet from the tracks if no stop bar) on both approaches to the crossing?				
Eastbound, to right: >400' Eastbound, to left: >400' Westbound, to right: >400' Westbound, to left: >400'				
12. If the sight distance is less than 400 feet, describe the structures, roadway or track curvature, visual obstacles or other characteristics that limit sight distance:				

Section 5 – Railroad Information

1. Railroad company: BNSF Railway					
2. Type of railroad at crossing: Common Carrier Logging Industrial					
Passenger Excursion					
3. Type of tracks at crossing: Main Line Siding or Spur					
4. Number of tracks at crossing: 2					
5. Average daily train traffic, freight: 23 freight					
Authorized freight train speed: 60 Operated freight train speed: 60					
6. Average daily train traffic, passenger: 8 AMTRAK + 26 ST = 34 passenger					
Authorized passenger train speed: 79 Operated passenger train speed: 79					
7. Describe any changes to the information in 1 through 4, above, expected within ten years: Amtrak increasing to 12 trains a day by the end of 2023					

Section 6 – Current Warning Devices

Provide a complete description of the warning devices currently located at the crossing (vehicle and pedestrian), including signs, gates, lights, train detection circuitry, and any other warning devices.

Current warning devices consist of:

- * R15-1 Crossbuck and R15-2P Number of Tracks signs
- * W10-1 Grade Crossing Advanced Warning signs on S 259th St
- * W10-2 Grade Crossing and Intersection Advanced Warning signs on 1st Ave S and 80th Ave S
- * Primary and supplemental I-13 Emergency Notifications Signs
- * Grade Crossing Pavement Markings on S 259th St
- * Stop Lines for crossing
- * Two-quadrant automatic gates for S 259th St
- * Automatic mast and overhead incandescent flashing lights for S 259th St and 1st Ave S
- * Pedestrian bells
- * Constant warning time detection

Section 7 – Description of Proposed Changes

Describe in detail the number and type of proposed automatic signals (vehicle and pedestrian), gates, other warning devices, and/or changes to train detection circuitry. (RCW 81.53.271) Please describe any other proposed changes at the crossing, including changes to the crossing surface, signage, pavement markings, etc. If sidewalks are being installed, please provide information on who will maintain them. Attach additional information sheets, if needed.

Proposed crossing modifications include:

- * Relocate Grade Crossing Pavement Markings
- * Relocate the crossing Stop Lines per the MUTCD
- * Install LED edge flashing R8-8 No Not Stop On Tracks signs for eastbound and westbound S 259th St in the northeast and southwest quadrants
- * Install double-sided R15-8 Look signs in all four quadrants
- * Install a two-foot wide, seven-inch tall non-traversable from the crossing to the east on S 259th St
- * Install an ADA-compliant detectable warning surface on the existing shoulder in the northwest quadrant
- * Reconstruct the shoulder and install an ADA-compliant detectable warning surface on the existing shoulder in the northeast guadrant
- *Upgrade all signals to LED

Section 8 – Illustration of Crossing

Attach a detailed diagram, design drawing, map, or other illustration showing the current and proposed layout of the road, crossing surface, and railway in the vicinity of the crossing, including shoulders, sidewalks, lanes of travel, bike lanes, warning devices, pavement markings and any other applicable crossing conditions.

Section 9 – Description of Public Safety Need

Describe and support the public safety need for the proposed changes. (RCW 81.53.261)

Public safety at this crossing will be improved by the installation of improved existing warning signs, installing additional warning signs, relocating pavement markings, making pedestrian improvements at the crossing, and installing a non-traversable median between directions of vehicle traffic on the east side of the crossing.

Section 10 - Approximate Cost of Installation and Related Work

Provide the approximate cost of installation and related work for the proposed changes to signals and/or warning devices. (RCW 81.53.271)

The approximate cost of the proposed changes to the warning devices is \$67,000. The approximate cost to upgrade the flashing lights is \$19,448.

Section 11 – Approximate Cost of Annual Maintenance

Provide the approximate cost of annual maintenance for the signals and/or warning devices. (RCW 81.53.271)

The approximate average annual cost of maintenance for the signs and pavement markings at this crossing is \$3,500 per year. The City of Kent will be responsible for the costs of maintaining the signs and pavement markings at this crossing with the exception of the Crossbuck (R15-1), number of tracks (R15-2P), and the Emergency Notification Signs (I-13) installed by BNSF.

Section 12 – Cost Apportionment

If the commission directs the installation of or changes to the warning devices requested in this petition, it will apportion installation and maintenance costs in accordance with the applicable statutes. (RCW 81.53.261-295)

Interested parties may instead enter into an agreement providing for the installation of signals or other warning devices or for the apportionment of the cost of installation and maintenance. (RCW 81.53.261) If the parties to this petition have reached an agreement related to apportionment of costs, please sign here to confirm:

Petitioner Signature:	Respondent Signature:	alex	Jukely
	1 6		

Section 13 – Waiver of Hearing by Respondent

Waiver of Hearing							
The undersigned represents warning devices at the follow	the Respondent in the petition to modify highway-rail grade crossing wing crossing.						
USDOT Crossing No. 0856	642Y						
as described by the Petitione	nditions at the crossing. We are satisfied the conditions are the same or in this docket. We agree the warning devices should be modified the commission without a hearing.						
Dated at Tacoma	, Washington, on the 6 day of April, 2023.						
	Alex Funderburg, Jr Printed name of Respondent Signature of Respondent's Representative Manager of Public Projects (WA, OR, BC) Title						
	206-625-6152 Phone Number alex.funderburgjr@bnsf.com Email Address 605 Puyallup Ave Tacoma, WA, 98421						
Mailing address							

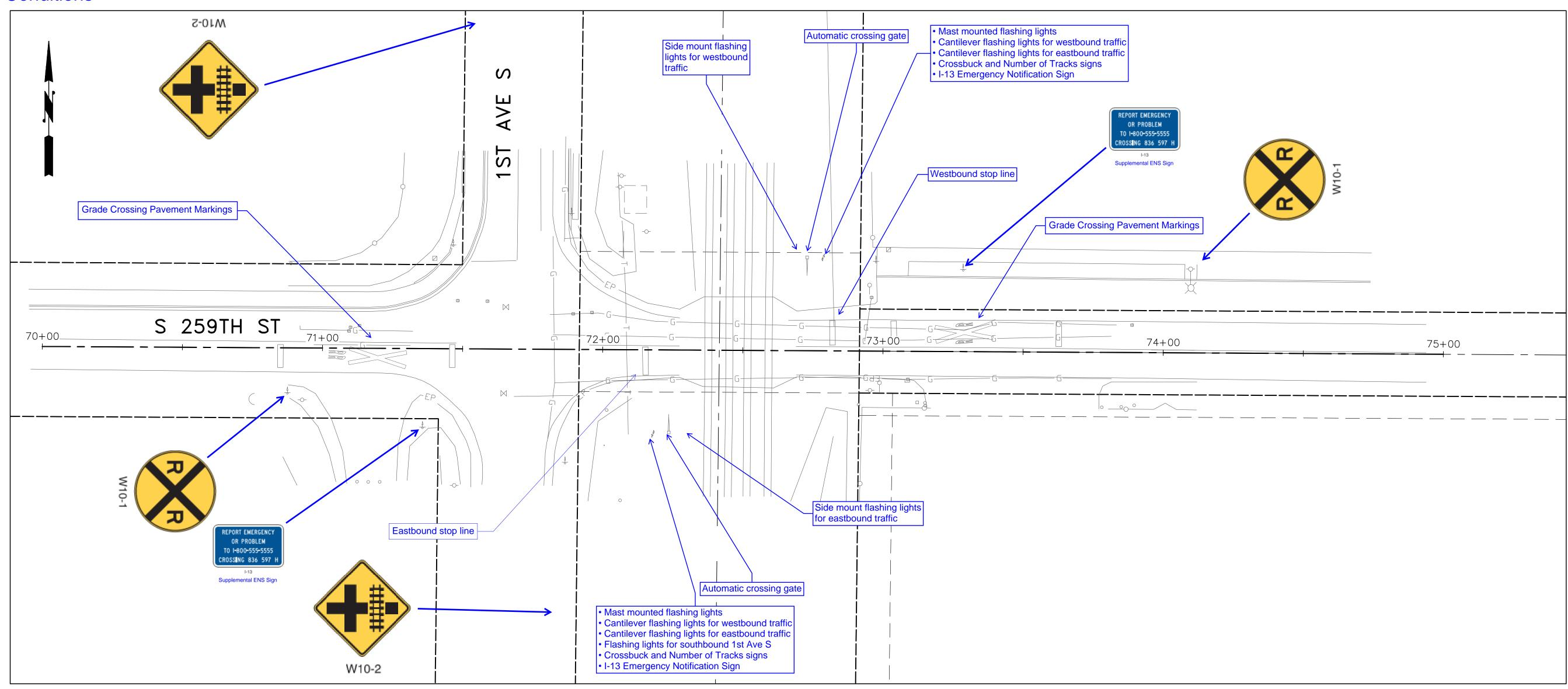
Checklist prior to submitting petition:

- ✓ Ensure all petition fields are completed.
- ✓ Ensure parties sign Section 12 regarding any Cost Apportionment agreement, if applicable.
- ✓ Obtain signature on Waiver of Hearing (Section 13). *If respondent fails to sign Waiver, advise UTC staff upon submission.*
- ✓ Attach copies of:
 - o Illustration of crossing (described in Section 8).
 - o Any other relevant documents to support the petition, including but not limited to support of public need, project information, etc.

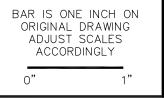
Submitting the petition: To officially file the petition, send the petition form and supporting documents to records@utc.wa.gov.


Questions: For questions, please contact:

Mike Turcott	Betty Young
Transportation Planning Specialist	Rail Safety Program Advisor
mike.turcott@utc.wa.gov	betty.young@utc.wa.gov
(360) 764-0572	(360) 292-5470



				DESIGNED:	BRAA	CHECKED: DNH	KENT PROJECT NO. 23-3028	SCALE: HORIZ: 1"=20'	В
				DRAWN:	BRAA	PROJECT ENGR: TJH	CONST. MGMT. REVIEW		
NO.	REVISION	BY	DATE	APPROVEC):	-	CITY ENGINEER	DATE	





S 259TH ST EXISTING CONDITIONS

BNSF RAILROAD QUIET ZONE

13 OF 14

FILE NO. BNSF_259th_Demo Plan

Existing Conditions

