Case 19-096 Ticket #19432412

Call Date: 9/30/19

Work to Begin: 10/3/19

Attached Documents:

- USIC Ticket 19432412 Report
 - Page 1: Ticket information
 - Pages 3-4: Ticket activity history
 - 10/2/19 (1:00pm) Locate Painted on-site
 - 10/3/19 (11:41am) Photos and notes uploaded after site revisited and painted
 - Pages 6, 8 & 9: Captures of District GIS maps
 - Pages 10 33: Photos from 10/3/19 Re-visit (photos from 9:22am to 9:37am)
 - Pages 34 88: Photos from original 10/2/19 visit (photos from 10:30am to 10:56am



2 FULL BUSINESS DAYS Washington Ticket#: 19432412 Send To: SNOPUD05 Seq No: 265 Map Ref: Date: 9/30/19 Time: 8:34 PM Transmit Original Call Date: 9/30/19 Time: 8:23 PM Type: CALL Work to Begin Date: 10/03/19 Time: 12:00 AM Caller Information _____ _____ Company : AUSTINS LEND-A-HAND CORP Type : CONTRACTOR Contact Name: KRISTINE BOUGIE Phone: (360)387-1442 Alt. Contact: AUSTIN - CELL - CALL Phone: (425)923-6510 Best Time : ANYTIME Address : PO BOX 186; STANWOOD, WA 98292 Fax : Caller Email: abougie@frontier.com Dig Site Information _____ Type of Work: EXTEND CULVERT, REGRADE AND ROAD CONSTRUCTION Work Being Done For: DON LEAKE Dig Site Location _____ County : ISLAND State: WA Place : CAMANO Address: 242 Street: TILLICUM WAY Nearest Intersecting Street: MOORE RD Location of Work: EXCAVATION SITE IS ON THE S SIDE OF THE ROAD. : ADD IS WITHIN 800FT WEST FROM THE INTERSECTION. MARK 15FT EITHER SIDE OF THE : WHITE DOTTED LINE LOCATED FROM THE WEST PROPERTY LINE GOING SOUTH INTO THE : WOODS FOR 400FT Remarks: AREA MARKED IN WHITE. Twp: 32N Rng: 3E Sect-Qtr: 17-SE-NE,16-SW-NW Map Excavation Coordinates for # Polygons: 1 Poly 1: NW Lat: 48.262576 Lon: -122.442305 SE Lat: 48.259111 Lon: -122.438603 Additional Members Notified: _____ District Company MarkingConcern CustService Repair
 CNG17
 CASCADE
 NATURAL
 GAS-MT
 VE
 (360)336-6156
 (888)522-1130
 (888)522-1130

 GTE01
 FRONTIER
 COMMUNICATIONS
 N
 (800)778-9140
 (877)462-8188
 (877)462-8188
Link To Map for SNOPUD05: https://wa.itic.occinc.com/A82H-TPW-SF2-2XS You can use the following link to send an all clear to the caller for this ticket: http://wa.itic.occinc.com/waAllClearA82H-TPW-SF2-2XS _____ Email From: wa@occinc.com Email_Subject: 2 FULL BUSINESS DAYS 19432412 Email_Recv_Date: 2019-09-30 22:34:27 CDT Email_Sent_Date: 2019-09-30 22:34:27 CDT Email_MessageID: <20191001033427.031C02E81E1E@or.occinc.com> Email_host: tickets7.811tickets.com Email_user: 811.wa.oc Email_To: 811.wa.oc@tickets.811tickets.com

Email_ContentType: text/plain; charset="us-ascii"

Email_Timestamp: 2019-09-30 22:35:34 CDT





Ticket Position:

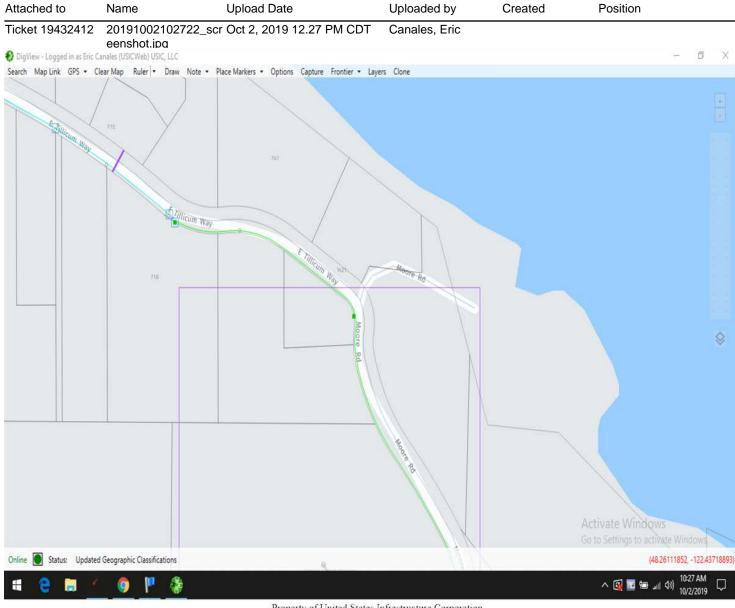
Attachments /isit / Work Status Status Parsed	Canales, Eric Canales, Eric Canales, Eric Canales, Eric	- FRONTIER TEL WA GTE01 Snopud Ele WA SNOPUD05 Wave Brnd WA	0 50 60 0	0 0 17 16 0	0 0 0	CDT Marked - Paint and Fla Marked - Paint and Fla	I CDT End: 10/2/19 1:01 PM ag (Closed) ag (Closed) y by: 'Canales, Eric' on: 2019-
/isit / Work Status	Canales, Eric Canales, Eric	TEL WA GTE01 Snopud Ele WA	0 50	0 17	0 0	Files jpg,55; Location:48.2629055,- Start: 10/2/19 1:00 PM CDT Marked - Paint and Fla	I CDT End: 10/2/19 1:01 PM ag (Closed)
/isit / Work	Canales, Eric	TEL WA	0	0	0	Files jpg,55; Location:48.2629055,- Start: 10/2/19 1:00 PM CDT	I CDT End: 10/2/19 1:01 PM
		-				Files jpg,55; Location:48.2629055,- Start: 10/2/19 1:00 PM	
Attachments	Canales, Eric	-	0	0	0	Files jpg,55;	.122.4419090
/isit / Work	Canales, Eric	-	0	0	0	Start: 10/2/19 12:27 P CDT	M CDT End: 10/2/19 1:00 PM
Assigned	Maneval, Joseph		0	0	0	Assigned from Click, T	amra to Canales, Eric
Assigned	Maneval, Joseph	WA	0	0	0	Assigned from Click, T	amra to Canales, Eric
Parsed	-	-	0	0	0	Time Type = Afterhour	rs
Parsed	-	-	0	0	0	Transmission #: null F	Feed: WAOC
Assigned	System	Snopud Ele WA SNOPUD05	0	0	0	Assigned from (-) to C	lick, Tamra
Assigned	System	FRONTIER TEL WA GTE01	0	0	0	Assigned from (-) to C	lick, Tamra
Addres Type Change	System	-	0	0	0	Set to: S	
Jarsed	-	TEL WA,Snopud Ele WA	0	0	0	Time Type = Afternoui	S
	-	TEL WA,Snopud Ele WA					
	System						
		-					1 000000 44
		-					
Гуре rafa	<u>User</u>	Utility				<u>.</u>	
y:							
ГЕ01	Marked	Paint and Flag			Cana	ales, Eric	CLOSED
		Paint and Flag Paint and Flag					CLOSED CLOSED
		Detail					Locate Open?
	EDAR01 IOPUD05 E01 /: ype nfo nfo Parsed Parsed Change chang change chang chang change change change chang	IDStatusIDAR01MarkedIOPUD05MarkedIOPUD05MarkedIE01MarkedIE01UserIfoSystemIfo<	m IDStatusDetailiDAR01MarkedPaint and FlagiOPUD05MarkedPaint and FlagiE01MarkedPaint and FlagiE01System-ifoSystem-ifoSystem-ifoSystemFRONTIER TEL WA, Snopud Ele WAifarsedSystem-ifangeSystem-ifangeSystem-ifangeSystem-ifangeSystem-ifangeSystem-ifangeSystem-ifangeSystem-ifangeSystem-ifangeifangeifangeifangeifangeifangeifangeifangeifangeifangeifangeifangeifangeifangeifangeifangeifangeifange-<	m IDStatusDetailEDAR01MarkedPaint and FlagIOPUD05MarkedPaint and FlagE01MarkedPaint and FlagE01MarkedPaint and Flagr:	m ID ID DAR01Status MarkedDetailIDAR01MarkedPaint and Flag Paint and FlagIOPUD05MarkedPaint and FlagE01MarkedPaint and FlagE01MarkedPaint and FlagrrrypeUserUtilityfroSystem-oSystem-nfoSystem-oSystem-nfoSystem-oSystem-rarsed-0parsedSystemFRONTIER EL WA, Snopud Ele WAparsedSystem-parsedSystem-parsedSystem-parsedSystem-parsedSystem-parsedSystemSnopud Ele WA SNOPUD05parsedSystemSnopud Ele WA SNOPUD05parsedparsedparsedparsedparsedparsedManeval, JosephSnopud Ele WA SNOPUD05parsedManeval, JosephSnopud Ele WA SNOPUD05parsedManeval, JosephSnopud Ele WA SNOPUD05parsedManeval, JosephSnopud Ele WA SNOPUD05parsedManeval, JosephSnopud Ele WA SnopudparsedManeval, JosephSnopud Ele WA SnopudparsenManeval, JosephSnopud Ele WA	m IDStatusDetailAssigIDAR01MarkedPaint and FlagCanalIOPUD05MarkedPaint and FlagCanalIC01MarkedPaint and FlagCanalIC01MarkedPaint and FlagCanalIC01MarkedPaint and FlagCanalIC01MarkedPaint and FlagCanalIC01MarkedPaint and FlagCanalIC01MarkedPaint and FlagCanalIC01System-00InfoSystem-00InfoSystem-00InfoSystem-00Parsed-RRONTIER TEL WA, Snopud Ele WA00ParsedSystemFRONTIER TEL WA GTE0100InfoSystem-00Parsed-000Parsed00Parsed00Parsed00Parsed00Parsed-000Parsed-000Parsed-000Parsed-000Parsed-000Parsed-000ParsedPaneval, JosephSnopud Ele WA SNOPUD0500ParsenPaneval	m IDStatusDetailAssigned ToIDAR01MarkedPaint and FlagCanales, EricIOPUD05MarkedPaint and FlagCanales, EricE01MarkedPaint and FlagCanales, EricE01MarkedPaint and FlagCanales, EricfcMarkedPaint and FlagCanales, EricfcVillityFeetMinuteAddr.ppeUserUtilityFeetMinuteAddr.fcSystem-000Emergency = falsenfoSystem-000Meet = falsenfoSystem-000Area = WA_SEA_BHAParsed-FRONTIER TEL WA, Snopud Ele WA000Transmission #: null FParsed-FRONTIER TEL WA, Snopud Ele WA000Set to: SsissignedSystem-000Assigned from (-) to CsissignedSystemSnopud Ele WA GTE01000Assigned from (-) to CwassignedManeval, JosephSnopud Ele WA SNOPUD05000Assigned from Click, TsisignedManeval, JosephSnopud Ele WA SNOPUD05000Assigned from Click, Tfisit / WorkCanales, Eric-000Assigned from Click, T



CDT			WA			
10/3 11:41 AM CDT	Attachments	Canales, Eric	-	0	0	0 Upload Intend: Files jpg,24; Location:48.3491706,-122.6117804
10/3 11:42 AM CDT	Note	Canales, Eric	-	0	0	0 showed back up at 9:29 am on 10/03/19, after recieving call on from supervisor at 8:48 am that I missed the wooded part of the locate request the white paint was on the trees approx 25 ft from pole. hooked up at pole and located 225 ft into woods.

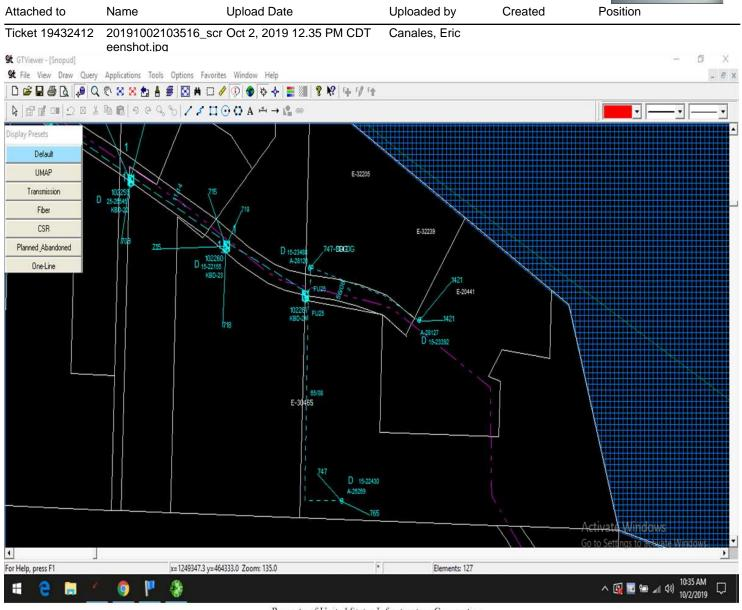


Attachments



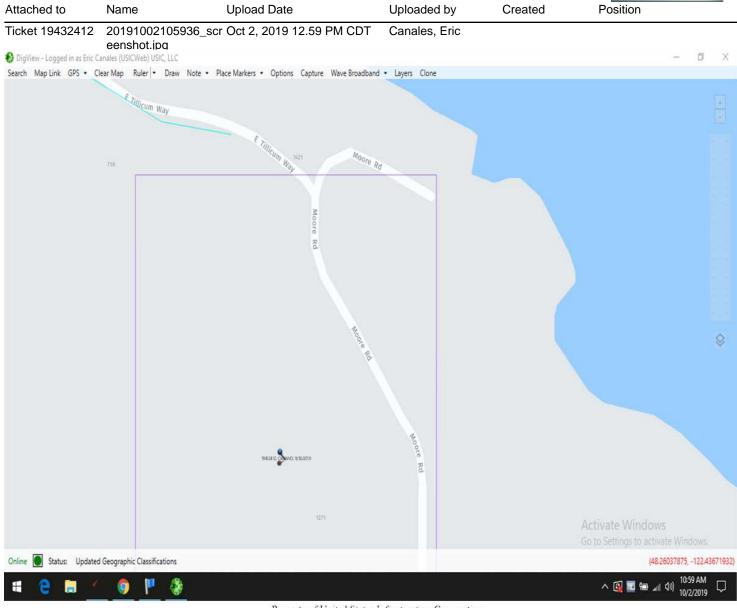
Property of United States Infrastructure Corporation Screenshot taken on 10/2/2019 10:27/23 AM





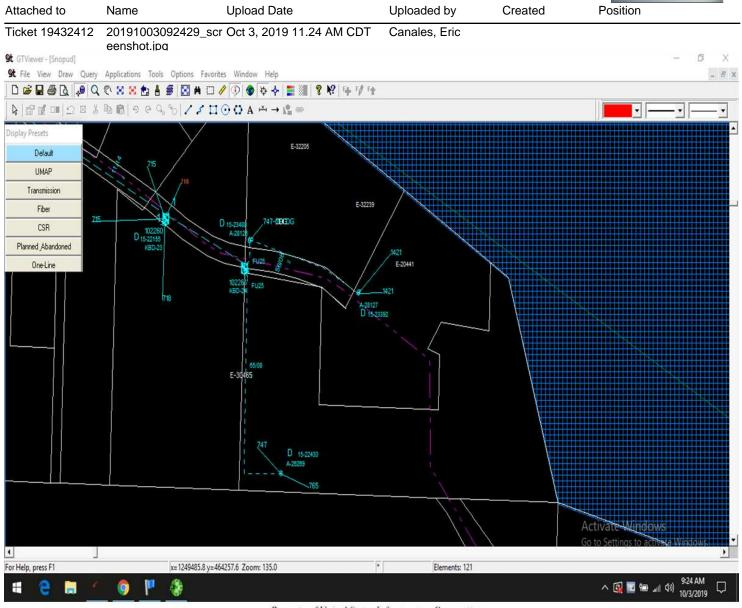
Property of United States Infrastructure Corporation Screenshot taken on 10/2/2019 10:35:16 AM





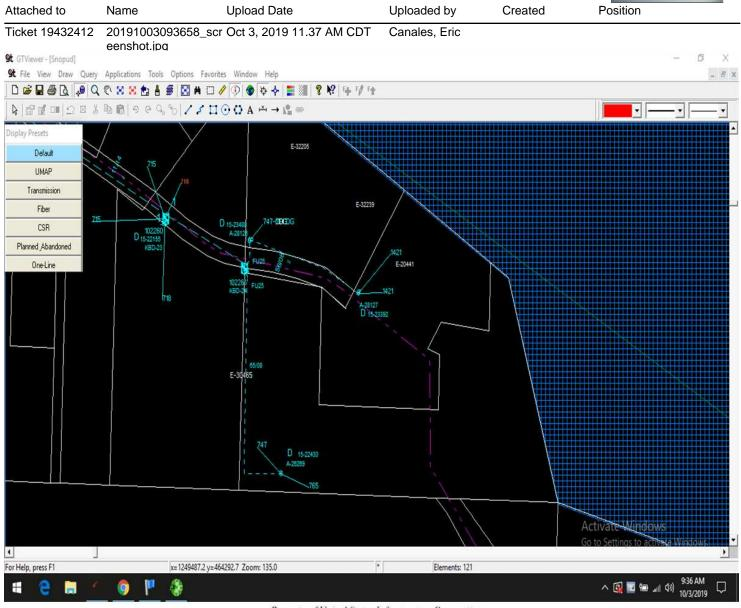
Property of United States Infrastructure Corporation Screenshot taken on 10/2/2019 10:59:36 AM





Property of United States Infrastructure Corporation Screenshot taken on 10/3/2019 9:24-29 AM





Property of United States Infrastructure Corporation Screenshot taken on 10/3/2019 9:36:59 AM





Property of United States Infrastructure Corporation Photo created on 10/03/2019 09:22:07 AM PDT





Property of United States Infrastructure Corporation Photo created on 10/03/2019 09:22:06 AM PDT





Property of United States Infrastructure Corporation Photo created on 10/03/2019 09:22:07 AM PDT






Property of United States Infrastructure Corporation Photo created on 10/03/2019 09:29:44 AM PDT





Property of United States Infrastructure Corporation Photo created on 10/03/2019 09:29:45 AM PDT





Property of United States Infrastructure Corporation Photo created on 10/03/2019 09:29:46 AM PDT





Property of United States Infrastructure Corporation Photo created on 10/03/2019 09:29:47 AM PDT





Property of United States Infrastructure Corporation Photo created on 10/03/2019 09:33:26 AM PDT





Property of United States Infrastructure Corporation Photo created on 10/03/2019 09:33:27 AM PDT





Property of United States Infrastructure Corporation Photo created on 10/03/2019 09:33:28 AM PDT





Property of United States Infrastructure Corporation Photo created on 10/03/2019 09:33:30 AM PDT





Property of United States Infrastructure Corporation Photo created on 10/03/2019 09:33:31 AM PDT





Property of United States Infrastructure Corporation Photo created on 10/03/2019 09:33:32 AM PDT





Property of United States Infrastructure Corporation Photo created on 10/03/2019 09:33:33 AM PDT





Property of United States Infrastructure Corporation Photo created on 10/03/2019 09:33:34 AM PDT





Property of United States Infrastructure Corporation Photo created on 10/03/2019 09:33:36 AM PDT






Property of United States Infrastructure Corporation Photo created on 10/03/2019 09:34:34 AM PDT





Property of United States Infrastructure Corporation Photo created on 10/03/2019 09:34:36 AM PDT





Property of United States Infrastructure Corporation Photo created on 10/03/2019 09:34:37 AM PDT






Property of United States Infrastructure Corporation Photo created on 10/03/2019 09:34:54 AM PDT





Property of United States Infrastructure Corporation Photo created on 10/03/2019 09:35:04 AM PDT





Property of United States Infrastructure Corporation Photo created on 10/03/2019 09:35:29 AM PDT





Property of United States Infrastructure Corporation Photo created on 10/03/2019 09:35:32 AM PDT





Property of United States Infrastructure Corporation Photo created on 10/03/2019 09:37:40 AM PDT





Property of United States Infrastructure Corporation Photo created on 10/02/2019 10:30:22 AM PDT





Property of United States Infrastructure Corporation Photo created on 10/02/2019 10:30:23 AM PDT





Property of United States Infrastructure Corporation Photo created on 10/02/2019 10:30:24 AM PDT





Property of United States Infrastructure Corporation Photo created on 10/02/2019 10:30:25 AM PDT





Property of United States Infrastructure Corporation Photo created on 10/02/2019 10:30:26 AM PDT





Property of United States Infrastructure Corporation Photo created on 10/02/2019 10:30:35 AM PDT





Property of United States Infrastructure Corporation Photo created on 10/02/2019 10:30:36 AM PDT





Property of United States Infrastructure Corporation Photo created on 10/02/2019 10:30:36 AM PDT





Property of United States Infrastructure Corporation Photo created on 10/02/2019 10:30:37 AM PDT





Property of United States Infrastructure Corporation Photo created on 10/02/2019 10:30:37 AM PDT





Property of United States Infrastructure Corporation Photo created on 10/02/2019 10:30:36 AM PDT





Property of United States Infrastructure Corporation Photo created on 10/02/2019 10:30:38 AM PDT





Property of United States Infrastructure Corporation Photo created on 10/02/2019 10:30:39 AM PDT





Property of United States Infrastructure Corporation Photo created on 10/02/2019 10:30:40 AM PDT






Property of United States Infrastructure Corporation Photo created on 10/02/2019 10:30:40 AM PDT






Property of United States Infrastructure Corporation Photo created on 10/02/2019 10:30:40 AM PDT






Property of United States Infrastructure Corporation Photo created on 10/02/2019 10:45:37 AM PDT





Property of United States Infrastructure Corporation Photo created on 10/02/2019 10:45:38 AM PDT





Property of United States Infrastructure Corporation Photo created on 10/02/2019 10:45:40 AM PDT





Property of United States Infrastructure Corporation Photo created on 10/02/2019 10:52:17 AM PDT





Property of United States Infrastructure Corporation Photo created on 10/02/2019 10:52:19 AM PDT





Property of United States Infrastructure Corporation Photo created on 10/02/2019 10:52:20 AM PDT





Property of United States Infrastructure Corporation Photo created on 10/02/2019 10:52:20 AM PDT





Property of United States Infrastructure Corporation Photo created on 10/02/2019 10:52:20 AM PDT





Property of United States Infrastructure Corporation Photo created on 10/02/2019 10:52:21 AM PDT





Property of United States Infrastructure Corporation Photo created on 10/02/2019 10:52:21 AM PDT





Property of United States Infrastructure Corporation Photo created on 10/02/2019 10:52:22 AM PDT





Property of United States Infrastructure Corporation Photo created on 10/02/2019 10:52:21 AM PDT





Property of United States Infrastructure Corporation Photo created on 10/02/2019 10:52:23 AM PDT





Property of United States Infrastructure Corporation Photo created on 10/02/2019 10:52:22 AM PDT





Property of United States Infrastructure Corporation Photo created on 10/02/2019 10:52:24 AM PDT





Property of United States Infrastructure Corporation Photo created on 10/02/2019 10:52:24 AM PDT





Property of United States Infrastructure Corporation Photo created on 10/02/2019 10:52:23 AM PDT





Property of United States Infrastructure Corporation Photo created on 10/02/2019 10:52:25 AM PDT





Property of United States Infrastructure Corporation Photo created on 10/02/2019 10:52:24 AM PDT





Property of United States Infrastructure Corporation Photo created on 10/02/2019 10:52:27 AM PDT





Property of United States Infrastructure Corporation Photo created on 10/02/2019 10:52:27 AM PDT





Property of United States Infrastructure Corporation Photo created on 10/02/2019 10:52:27 AM PDT





Property of United States Infrastructure Corporation Photo created on 10/02/2019 10:52:27 AM PDT





Property of United States Infrastructure Corporation Photo created on 10/02/2019 10:52:30 AM PDT





Property of United States Infrastructure Corporation Photo created on 10/02/2019 10:52:31 AM PDT





Property of United States Infrastructure Corporation Photo created on 10/02/2019 10:52:32 AM PDT





Property of United States Infrastructure Corporation Photo created on 10/02/2019 10:52:35 AM PDT





Property of United States Infrastructure Corporation Photo created on 10/02/2019 10:52:35 AM PDT





Property of United States Infrastructure Corporation Photo created on 10/02/2019 10:52:36 AM PDT





Property of United States Infrastructure Corporation Photo created on 10/02/2019 10:52:36 AM PDT





Property of United States Infrastructure Corporation Photo created on 10/02/2019 10:52:36 AM PDT





Property of United States Infrastructure Corporation Photo created on 10/02/2019 10:52:35 AM PDT





Property of United States Infrastructure Corporation Photo created on 10/02/2019 10:55:58 AM PDT





Property of United States Infrastructure Corporation Photo created on 10/02/2019 10:55:59 AM PDT





Property of United States Infrastructure Corporation Photo created on 10/02/2019 10:55:59 AM PDT





Property of United States Infrastructure Corporation Photo created on 10/02/2019 10:56:00 AM PDT





Property of United States Infrastructure Corporation Photo created on 10/02/2019 10:55:59 AM PDT





Property of United States Infrastructure Corporation Photo created on 10/02/2019 10:56:01 AM PDT





Property of United States Infrastructure Corporation Photo created on 10/02/2019 10:56:00 AM PDT



Attached to	Name	Upload Date	Uploaded by	Created	Position
Ticket 19432412	WAOC-2019-09-30- 22-35-34-391.txt	Sep 30, 2019 10.36 PM CDT	System		

Ticket 19432412 WAOC-2019-09-30- Sep 30, 2019 10.36 PM CDT System 22-35-41-148.txt