Exh. SS-4 Docket TP-190976 Witness: Scott Sevall

BEFORE THE WASHINGTON UTILITIES AND TRANSPORTATION COMMISSION

WASHINGTON UTILITIES AND TRANSPORTATION COMMISSION,

DOCKET TP-190976

Complainant,

v.

PUGET SOUND PILOTS,

Respondent.

EXHIBIT TO TESTIMONY OF

Scott Sevall

STAFF OF WASHINGTON UTILITIES AND TRANSPORTATION COMMISSION

Vessel Entry and Transit Report

May 27, 2020

Exh. SS-4 Docket TP-190976 Page 1 of 10



VEAT 2019

Vessel Entries and Transits for Washington Waters

March 2020 Publication 20-08-004

Publication and Contact Information

This document is available on the Department of Ecology's website at: <u>https://fortress.wa.gov/ecy/publications/summarypages/1908001.html</u>

For more information contact:

Lori Crews, Vessel Inspector

Spill Prevention, Preparedness, & Response Program P.O. Box 47600 Olympia, WA 98504-7600 Phone: 360-561-9661 Email: <u>lori.crews@ecy.wa.gov</u>

Washington State Department of Ecology – <u>www.ecology.wa.gov</u>

| • | Headquarters, Olympia | 360-407-6000 |
|---|-------------------------------------|--------------|
| • | Northwest Regional Office, Bellevue | 425-649-7000 |
| • | Southwest Regional Office, Olympia | 360-407-6300 |
| • | Central Regional Office, Union Gap | 509-575-2490 |
| • | Eastern Regional Office, Spokane | 509-329-3400 |

To request ADA accommodation including materials in a format for the visually impaired, call Ecology at 360-407-7211 or visit <u>https://ecology.wa.gov/accessibility</u>. People with impaired hearing may call Washington Relay Service at 711. People with speech disability may call TTY at 877-833-6341.

Overview

This Vessel Entries and Transits (VEAT) data is offered by the Washington State Department of Ecology (Ecology) in response to public requests for information about commercial vessel traffic in Washington waters. The data identifies vessels tracked by Ecology. These include:

- Cargo and passenger vessels 300 gross tons and larger; and
- Tank ships and tank barges, transporting oil, of any tonnage.
- Starting in 2007, VEAT data classifies tankers carrying edible oil or tallow as tank ships and not cargo & passenger (C&P) vessels. This change reflects the change in the definition of "oil" under Washington State law. See page 3 tank ship classifications, in VEAT for detailed descriptions of how tank ships are classified and counted for this report.
- Starting in 2011, VEAT lists Articulated Tug Barge (ATB) transits separately. See page 2.

VEAT lists data by vessel destination and vessel type, and does not reflect specific products or commodities transported or delivered.

Exh. SS-4 Docket TP-190976 Page 4 of 10

VEAT 2019

Terms and Definitions

C & P

Cargo and passenger vessels 300 gross tons or larger.

Tank ship (tanker)

A self-propelled tank vessel of any gross tonnage, engaged in the transport of oil, chemicals, tallow, or biologically derived plant oils. See the next section, "Tank Ship Classifications in VEAT," for detailed description of how tankers are classified and counted for this report.

Entering transit

The passage of a vessel from sea or from Canadian waters into Washington State waters, regardless of destination. The trip back to sea is not counted. A vessel may be credited with multiple entering transits over a specified period, such as a calendar year. Entering transits on the Columbia River that call at a Washington port and an Oregon port during a single voyage on the Columbia River are counted as an entering transit bound for a Washington port.

Individual vessel

A vessel counted only once within a specified time period (such as a calendar year), even if the vessel calls in Washington State waters more than once during the specified time period.

Articulated tug barge (ATB)

An ATB is a combination vessel consisting of a tank barge and a tug boat with the tug connected in a notch in the stern of the barge by means of connecting pins or other fixed mechanical equipment. ATBs are counted separately from tank barges in this report.

Tank barge

A barge of any tonnage, engaged in the transport of oil, chemicals, tallows, or biologically derived plant oils.

Tank barge/ATBs transit

Any significant move between two locations, via Washington State waters, while transporting oil, chemicals, tallows, or biologically derived plant oils.

Ferry

Any ferry boat 300 gross tons or larger operating in Washington State waters. Ferries with a fuel capacity of fewer than 6,000 gallons are not regulated by Ecology, even if they are 300 gross tons or larger. There were no ferries of 300 gross tons or larger operating on the Columbia River or in Grays Harbor/Aberdeen during calendar year 2019. A ferry transit is defined as any trip from an origination terminal to a destination terminal.

VEAT 2019

Tank Ship Classifications in VEAT

Chemical tankers

Chemical tankers are counted as petroleum tankers. Prior to 2007, chemical tankers carrying non-petroleum products and edible oil were counted as cargo and passenger vessels. As of 2007, these vessels are counted as tankers to reflect the change in the definition of "oil" under Washington State law. Chemical tankers are included in the tank ship section of VEAT, items 10-18.

Oil tankers

Tankers certified to carry oil are counted as tankers. Prior to 2007, oil tankers carrying tallow or biologically derived plant oils (such as bio-diesel) were counted as cargo and passenger vessels. As of 2007, these vessels are counted as tank ships to reflect the change in the definition of "oil" under Washington State law. Oil tankers are included in the tank ship section of VEAT, items 10-18.

LNG, LPG, and LG tankers

Liquefied Natural Gas (LNG), Liquefied Petroleum Gas (LPG), and Liquefied Gas (LG) tankers are counted as bulk cargo carriers. These specialized vessels are not certified to transport crude oil, refined petroleum products, or chemicals. Some examples of the products carried by these vessels are: LNG (methane), LPG (propane or butane), and LG (anhydrous ammonia). LNG, LPG, and LG tankers are included in the cargo and passenger section of VEAT, items 1-9.

O/B/O vessels (oil/bulk/ore)

O/B/O vessels are multi-purpose tanker/bulkers that are certified to transport petroleum products and chemicals. O/B/O vessels that transported oil in Washington during the calendar year are included in the tank ship section of VEAT, items 10-18.

Tankers bound for shipyards

Tankers bound for shipyards for repair and routine maintenance are required to be empty, clean, and gas-free. Since these vessels are not transporting petroleum products or chemicals, they are included in the cargo and passenger section of VEAT, items 1-9.

Tankers bound for lay-up

Tankers bound for lay-up are required to be empty, clean and gas-free. These vessels are included in the cargo and passenger section of VEAT, items 1-9.

Exh. SS-4 Docket TP-190976 Page 6 of 10

VEAT 2019

Vessel Entries and Transits: 2019

| Table 1: VESSEL TYPE AND DESTINATION | ENTERING TRANSITS | INDIVIDUAL VESSELS |
|--|--|---|
| 1) C & P bound for Washington ports in Puget Sound via Strait of Juan de Fuca | 1497 | 662 |
| 2) C & P bound for Washington ports in Puget Sound via Strait of Georgia & Haro Strait | 617 | 188 |
| 3) C & P bound for Washington ports on the Columbia River | 751 | 604 |
| 4) C & P bound for Grays Harbor/Aberdeen | 82 | 62 |
| 5) C & P bound for Washington ports (sum of 1-4 above) | 2947 | 1516 |
| 6) C & P bound for Oregon ports on the Columbia River | 436 | 336 |
| 7) C & P bound for Canadian ports via Strait of Juan de Fuca | 2784 | 1561 |
| 8) C & P bound for U.S. ports (sum of 5 & 6 above) | 3383 | 1852 |
| 9) C & P grand total (sum of 7 & 8 above) | 6167 | 3413 |
| 10) Tank ships bound for Washington ports in Puget Sound via Juan de Fuca | 355 | 124 |
| 11) Tank ships bound for WA ports in Puget Sound via Strait of Georgia & Haro Strait | 26 | 15 |
| 12) Tank ships bound for Washington ports on the Columbia River | 15 | 10 |
| 13) Tank ships bound for Grays Harbor/Aberdeen | 3 | 3 |
| 14) Tank ships bound for Washington ports (sum of 10-13 above) | 399 | 152 |
| 15) Tank ships bound for Oregon ports on the Columbia River | 62 | 28 |
| 16) Tank ships bound for Canadian ports via Strait of Juan de Fuca | 177 | 113 |
| 17) Tank ships bound for U.S. ports (sum of 14 & 15 above) | 461 | 180 |
| 18) Tank ship grand total (sum of 16 & 17 above) | 638 | 293 |
| 19) Grand totals: all vessels, all destinations (sum of 9 & 18 above) | 6805 | 3706 |
| | 0005 | 5700 |
| | BARGE | ATB TRANSITS |
| Table 2: TANK BARGES/ATB (OPERATING AREA) | | |
| Table 2: TANK BARGES/ATB (OPERATING AREA) 1) Puget Sound | BARGE TRANSITS | ATB TRANSITS |
| Table 2: TANK BARGES/ATB (OPERATING AREA) 1) Puget Sound 2) Entering transits to Puget Sound | BARGE TRANSITS 3749 | ATB TRANSITS |
| Table 2: TANK BARGES/ATB (OPERATING AREA) 1) Puget Sound 2) Entering transits to Puget Sound 3) Columbia River | BARGE TRANSITS 3749 195 | ATB TRANSITS |
| Table 2: TANK BARGES/ATB (OPERATING AREA) 1) Puget Sound 2) Entering transits to Puget Sound 3) Columbia River 4) Entering transits to Columbia River | BARGE TRANSITS 3749 195 864 | ATB TRANSITS 1027 296 263 |
| Table 2: TANK BARGES/ATB (OPERATING AREA) 1) Puget Sound 2) Entering transits to Puget Sound 3) Columbia River 4) Entering transits to Columbia River 5) Grays Harbor/Aberdeen | BARGE TRANSITS 3749 195 864 37 | ATB TRANSITS 1027 296 263 126 |
| Table 2: TANK BARGES/ATB (OPERATING AREA) 1) Puget Sound 2) Entering transits to Puget Sound 3) Columbia River 4) Entering transits to Columbia River | BARGE TRANSITS 3749 195 864 37 0 | ATB TRANSITS 1027 296 263 126 0 |
| Table 2: TANK BARGES/ATB (OPERATING AREA) 1) Puget Sound 2) Entering transits to Puget Sound 3) Columbia River 4) Entering transits to Columbia River 5) Grays Harbor/Aberdeen 6) Grand total of transits in Washington waters (sum of 1, 3, & 5 above) 7) Total number of individual tank barges/ATBs operating in WA State waters in 2017 | BARGE TRANSITS 3749 195 864 37 0 4613 | ATB TRANSITS 1027 296 263 126 0 1290 |
| Table 2: TANK BARGES/ATB (OPERATING AREA) 1) Puget Sound 2) Entering transits to Puget Sound 3) Columbia River 4) Entering transits to Columbia River 5) Grays Harbor/Aberdeen 6) Grand total of transits in Washington waters (sum of 1, 3, & 5 above) 7) Total number of individual tank barges/ATBs operating in WA State waters in 2017 Table 2a: TANK BARGES/ATB Companies (OPERATING AREA) | BARGE TRANSITS 3749 195 864 37 0 4613 51 | ATB TRANSITS 1027 296 263 126 0 1290 15 |
| Table 2: TANK BARGES/ATB (OPERATING AREA) 1) Puget Sound 2) Entering transits to Puget Sound 3) Columbia River 4) Entering transits to Columbia River 5) Grays Harbor/Aberdeen 6) Grand total of transits in Washington waters (sum of 1, 3, & 5 above) 7) Total number of individual tank barges/ATBs operating in WA State waters in 2017 Table 2a: TANK BARGES/ATB Companies (OPERATING AREA) 8) Number of barge/ATB companies that operate tank barges in Puget Sound | BARGE TRANSITS 3749 195 864 37 0 4613 51 BARGE | ATB TRANSITS 1027 296 263 126 0 1290 15 ATB |
| Table 2: TANK BARGES/ATB (OPERATING AREA) 1) Puget Sound 2) Entering transits to Puget Sound 3) Columbia River 4) Entering transits to Columbia River 5) Grays Harbor/Aberdeen 6) Grand total of transits in Washington waters (sum of 1, 3, & 5 above) 7) Total number of individual tank barges/ATBs operating in WA State waters in 2017 Table 2a: TANK BARGES/ATB Companies (OPERATING AREA) 8) Number of barge/ATB companies that operate tank barges in Puget Sound 9) Number of barge/ATB companies that operate tank barges on the Columbia River | BARGE TRANSITS 3749 195 864 37 0 4613 51 BARGE 10 | ATB TRANSITS 1027 296 263 126 0 1290 1290 15 ATB 4 |
| Table 2: TANK BARGES/ATB (OPERATING AREA) 1) Puget Sound 2) Entering transits to Puget Sound 3) Columbia River 4) Entering transits to Columbia River 5) Grays Harbor/Aberdeen 6) Grand total of transits in Washington waters (sum of 1, 3, & 5 above) | BARGE TRANSITS 3749 195 864 37 0 4613 51 BARGE 10 6 | ATB TRANSITS 1027 296 263 126 0 1290 15 ATB 4 3 |
| Table 2: TANK BARGES/ATB (OPERATING AREA) 1) Puget Sound 2) Entering transits to Puget Sound 3) Columbia River 4) Entering transits to Columbia River 5) Grays Harbor/Aberdeen 6) Grand total of transits in Washington waters (sum of 1, 3, & 5 above) 7) Total number of individual tank barges/ATBs operating in WA State waters in 2017 Table 2a: TANK BARGES/ATB Companies (OPERATING AREA) 8) Number of barge/ATB companies that operate tank barges on the Columbia River 10) Total number of barge/ATB companies that operate tank barges on the Columbia River 10) Total number of barge/ATB companies that operate tank barges on the Columbia River | BARGE TRANSITS 3749 195 864 37 0 4613 51 BARGE 10 6 11 | ATB TRANSITS 1027 296 263 126 0 1290 1290 15 ATB 4 3 4 3 4 INDIVIDUAL |
| Table 2: TANK BARGES/ATB (OPERATING AREA) 1) Puget Sound 2) Entering transits to Puget Sound 3) Columbia River 4) Entering transits to Columbia River 5) Grays Harbor/Aberdeen 6) Grand total of transits in Washington waters (sum of 1, 3, & 5 above) 7) Total number of individual tank barges/ATBs operating in WA State waters in 2017 Table 2a: TANK BARGES/ATB Companies (OPERATING AREA) 8) Number of barge/ATB companies that operate tank barges on the Columbia River 10) Total number of barge/ATB companies that operate tank barges on WA waters | BARGE TRANSITS 3749 195 864 37 0 4613 51 BARGE 10 6 11 TRANSITS | ATB TRANSITS 1027 296 263 126 0 1290 1290 15 ATB 4 3 4 INDIVIDUAL FERRIES |

4) Total (sum of 1-3 above)

27

166,220

VEAT 2019

| Table 4: COMMERCIAL FISHING VESSELS AND FACTORY FISHING VESSELS/ FISH PROCESSORS | ENTERING TRANSITS | INDIVIDUAL VESSELS |
|---|----------------------|-----------------------|
| 1) Commercial fishing vessels bound for Washington ports via Strait of Juan de Fuca | 30 | 24 |
| 2) Commercial fishing vessels bound for WA ports via Strait of Georgia & Haro Strait | 7 | 5 |
| 3) Total commercial fishing vessels bound for Washington ports in Puget Sound via Strait of Juan de Fuca, Strait of Georgia, and Haro Strait (sum of 1 & 2 above) | 37 | 29 |
| 4) Commercial fishing vessels bound for Canadian ports via Strait of Juan de Fuca | 27 | 7 |
| 5) Total commercial fishing vessels bound for Washington ports in Puget Sound or transiting Washington waters enroute to Canada (sum of 3 & 4 above) | 64 | 36 |
| 6) Factory fishing vessels/fish processors bound for Washington ports via Strait of Juan de Fuca | 74 | 27 |
| 7) Factory fishing vessels/fish processors bound for Washington ports via Strait of Georgia and Haro Strait | 9 | 7 |
| 8) Total factory fishing vessels/fish processors bound for WA ports in Puget Sound via Strait of Juan de Fuca, Strait of Georgia, and Haro Strait (sum of 6 & 7 above) | 83 | 34 |
| 9) Factory fishing vessels/fish processors bound for Canadian ports via Strait of Juan de Fuca | 14 | 2 |
| 10) Total factory fishing vessels/fish processors bound for Washington ports in Puget Sound or transiting Washington waters enroute to Canada (sum of 8 & 9 above) | 97 | 36 |
| 11) Grand total any type fishing vessel bound for Washington ports in Puget Sound or transiting Washington waters enroute to Canada (sum of 5 & 10 above) | 161 | 72 |

NOTE: Fishing vessels and factory fishing vessels/fish processors are also included in cargo and passenger totals.

Fishing vessel classification

Commercial fishing vessel

Any commercial fishing vessel 300 gross tons or larger, including: trawlers, seiners, purse seiners, longliners, crabbers, ground fishers, scallopers, etc.

Factory fishing vessel/fish processor

Any commercial factory fishing vessel or fish processor 300 gross tons or larger "that commercially prepares fish or fish products other than by gutting, decapitating, gilling, skinning, shucking, icing, freezing, or brine chilling." [USCG definition contained in *Federal Requirements for Commercial Fishing Industry Vessels.*]

Data collection

Current data

All data in this publication is for calendar year 2019.

Previous data

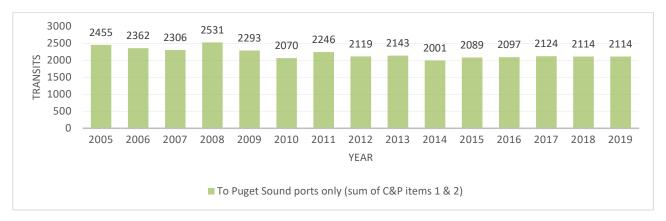
Ecology has collected Vessel Entry And Transit data for Washington waters since 1993. To access VEAT reports, visit: <u>https://ecology.wa.gov/Spills-</u> <u>Cleanup/Spills/Oil-spill-</u> prevention/Preventing-spills.

Exh. SS-4 Docket TP-190976 Page 8 of 10

VEAT 2019

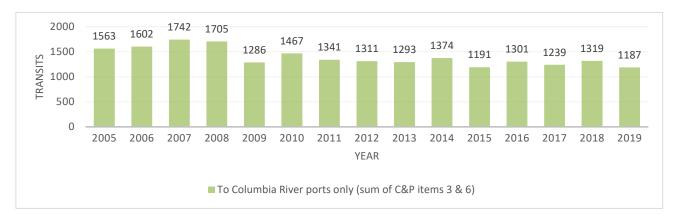
Comparison of VEAT 2005 through VEAT 2019

Cargo and Passenger Vessels: Entering Transits into Washington Waters

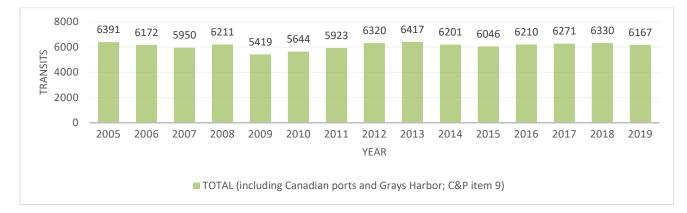


To Puget Sound ports only: Sum of Table 1, items 1 & 2

To Columbia River ports only: Sum of Table 1, items 3 & 6

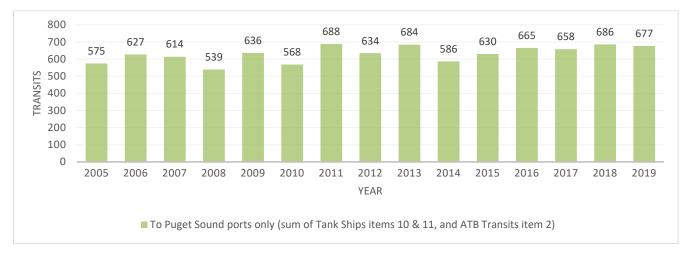


GRAND TOTAL: Table 1, item 9 (includes Canadian and Washington ports)



VEAT 2019

Tank Ships and ATBs: Entering Transits into Washington Waters

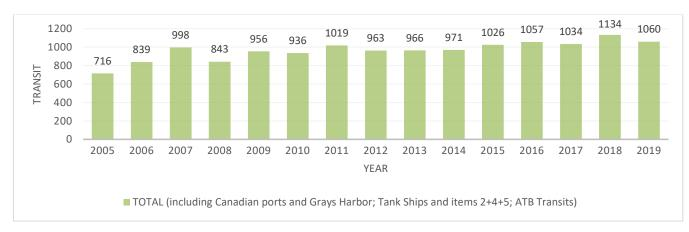


To Puget Sound ports only: Sum of Table 1, items 10 & 11; and Table 2, item 2

To Columbia River ports only: Sum of Table 1, items 12 & 15; and Table 2, item 4



GRAND TOTAL: Table 1, item 18; and Table 2, items 2, 4, & 5



Exh. SS-4 Docket TP-190976 Page 10 of 10

VEAT 2019

Data Sources

Marine Exchange of Puget Sound

Strait of Juan de Fuca and Puget Sound

Chamber of Shipping of British Columbia

Strait of Georgia, Haro Strait, and Puget Sound

Merchants Exchange of Portland

Columbia, Willamette, and Snake River Systems

Washington State Ferries

Puget Sound ferry traffic

Alaska Marine Highway System

Washington/Alaska ferry traffic

Black Ball Transport, Inc.

Washington/Victoria ferry traffic

Columbia River Pilots

Tankers bound for lay-up on Columbia River

Vigor Marine Seattle

Tankers bound for Vigor Marine, Seattle

Vigor Marine Shipyard

Tankers bound for Vigor Marine, Portland (Swan Island)

J.R. Simplot Company – Portland

LNG/LPG/LG tankers calling at J.R. Simplot – Rivergate

Spills Program Integrated Information System

Vessel data collected by the Department of Ecology

Ecology Advance Notice of Transfer Database

Oil transfer data collected by the Department of Ecology

Olympic Coast National Marine Sanctuary (OCNMS)

For information on the Area To Be Avoided (ATBA) off the Washington coast, visit the OCNMS website at: <u>https://olympiccoast.noaa.gov/protect/</u> <u>incidentresponse/atba.html</u>